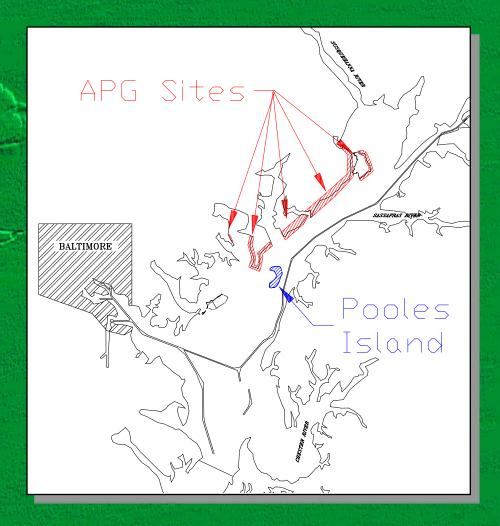
What about Aberdeen Proving Ground?





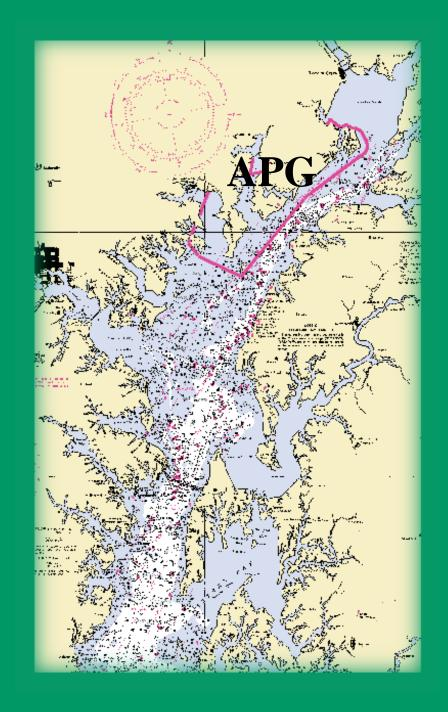
What is APG?

- federal property bordering Bay
- active military base
- garrison + 56 major tenants
- extensive military activities
 - many "classified" missions
 - military research center



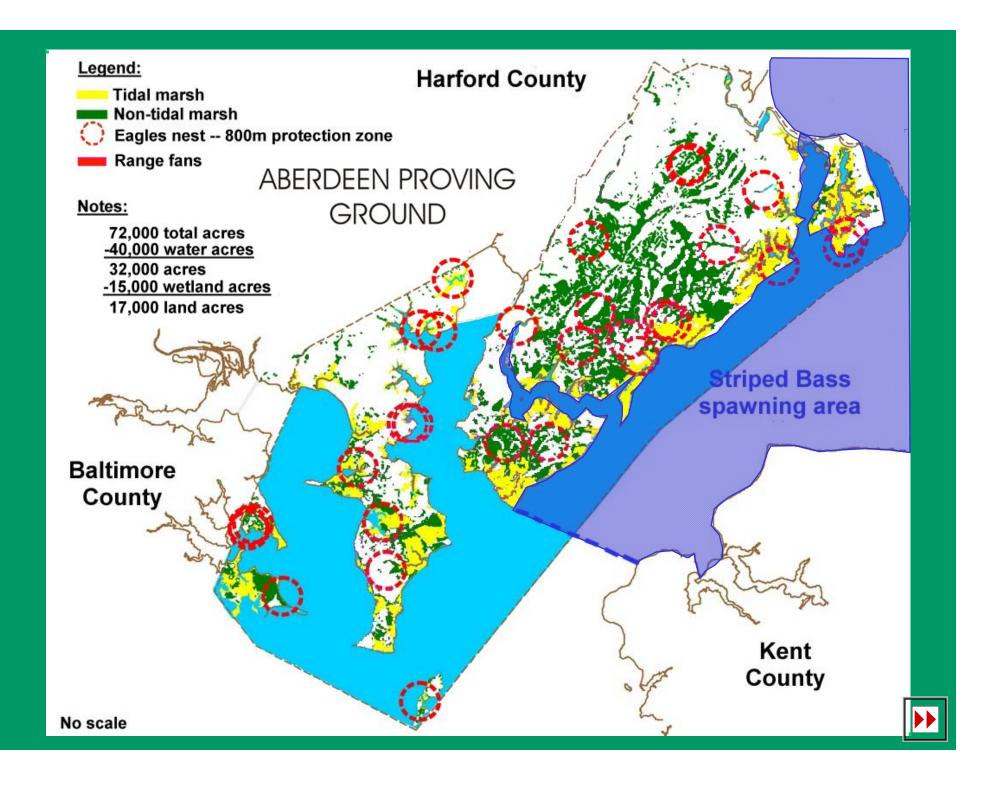
Why is APG of Interest?

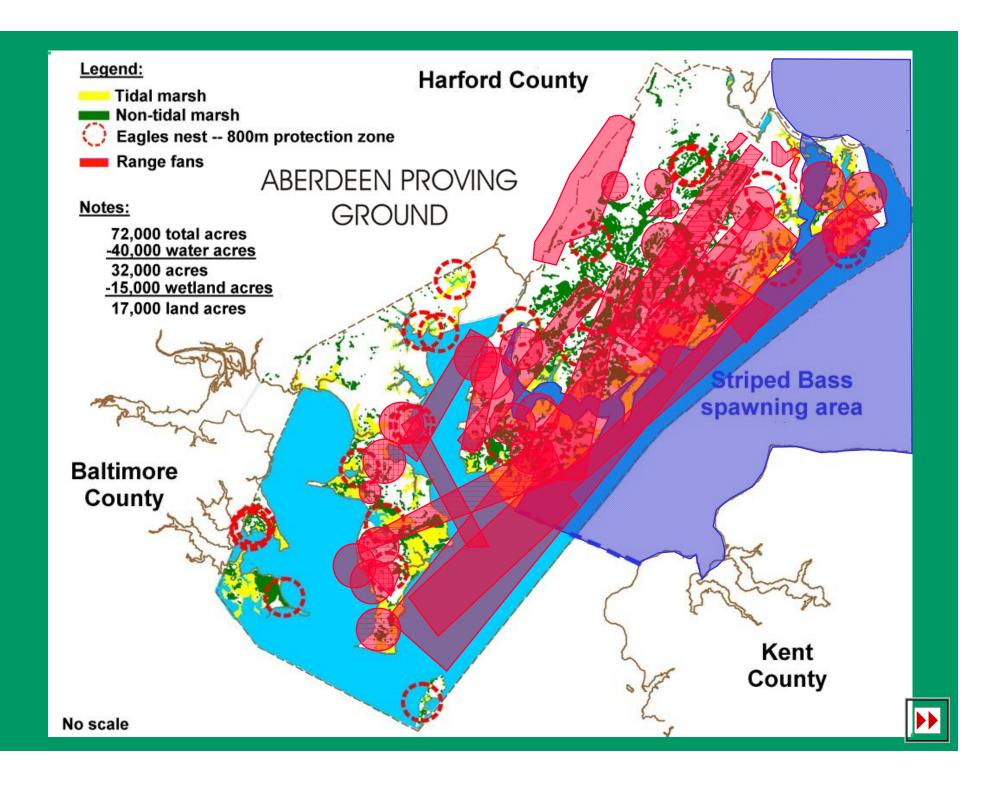
- Near Upper
 Bay Shipping
 Channels
- Covers much
 of western
 shoreline

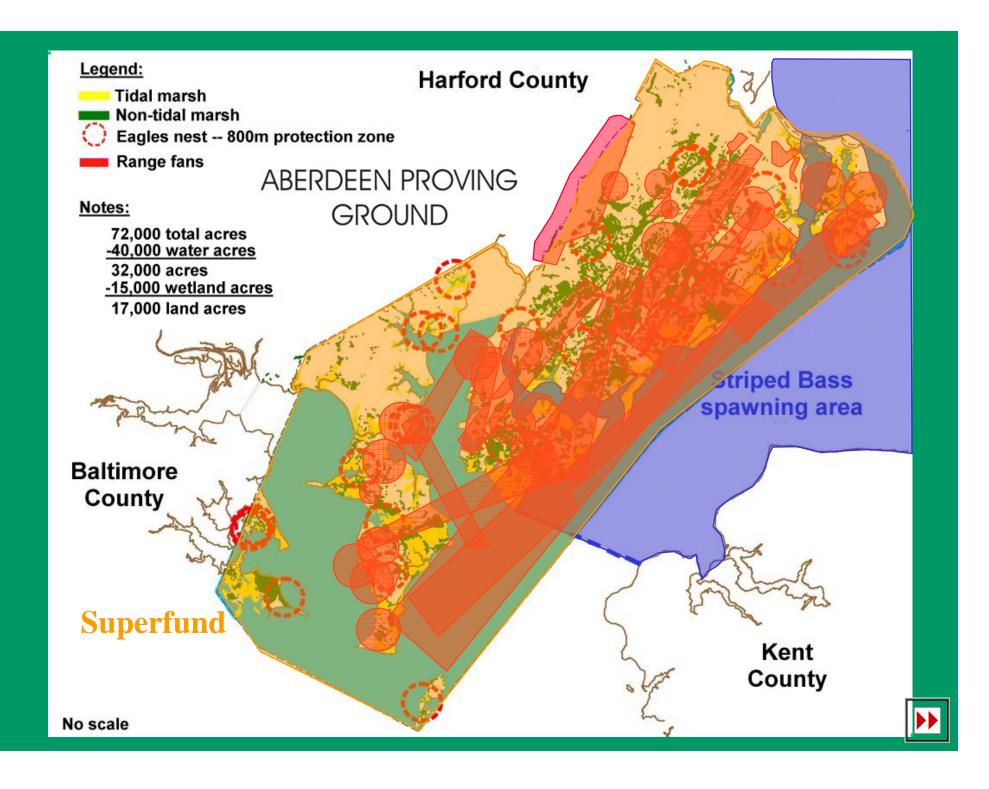


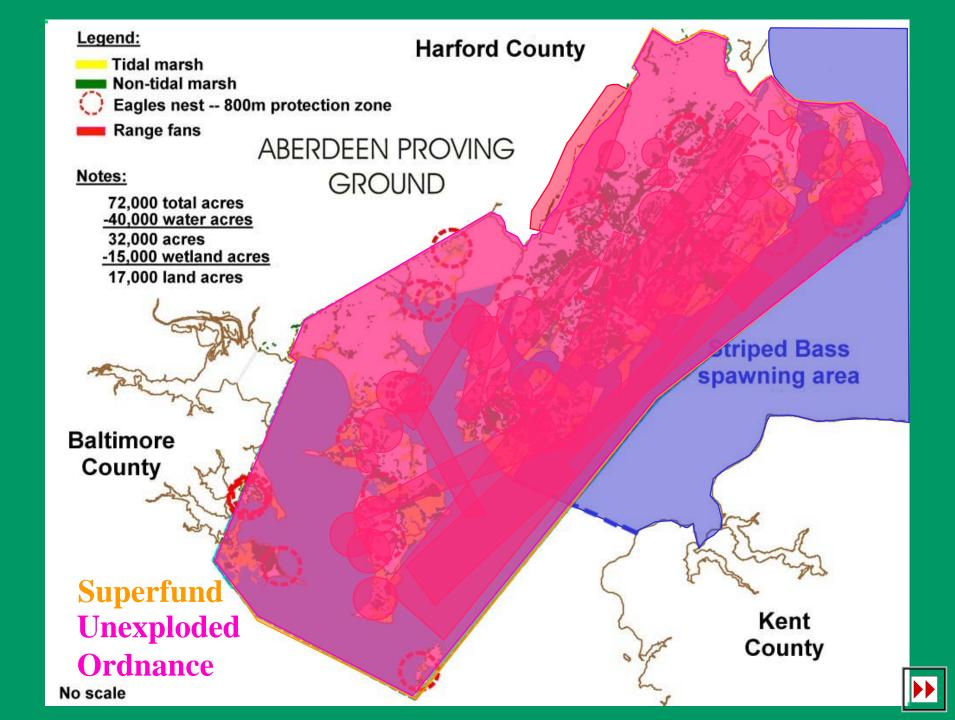
APG Features

- total acreage: approx 72,000
- open water: 40,000 acres
- wetlands: 15,000 acres
- <u>upland area</u>: 17,000 acres of terrestrial habitat (including 23 eagles nests) and developed areas









What Are The Problems With APG?

- military missions
 - developed areas
- extensive upland & aquatic habitat
 - widespread chemical contamination
 - widespread unexploded ordnance (superfund site)
 - •rare, threatened & endangered species





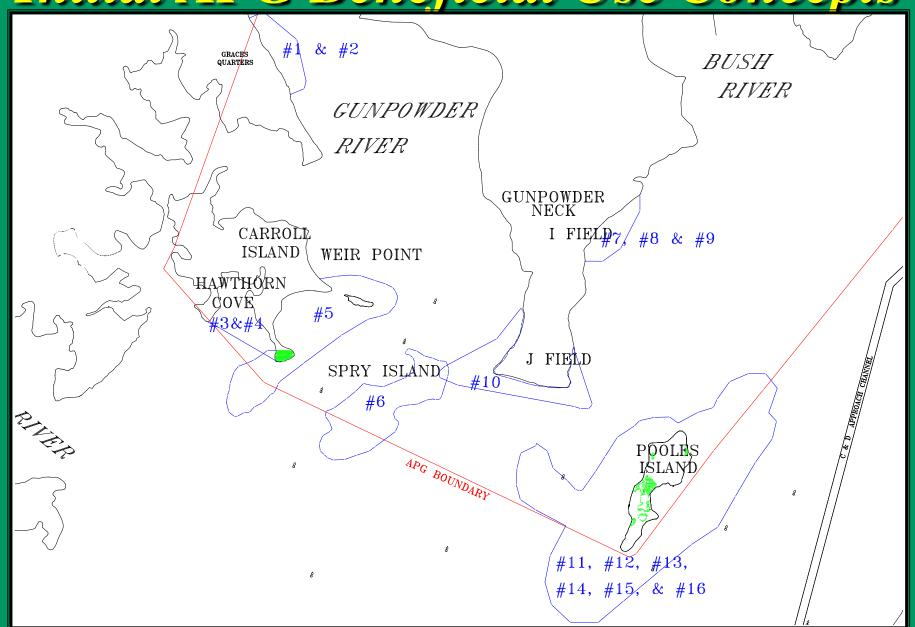
Unexploded Ordnance

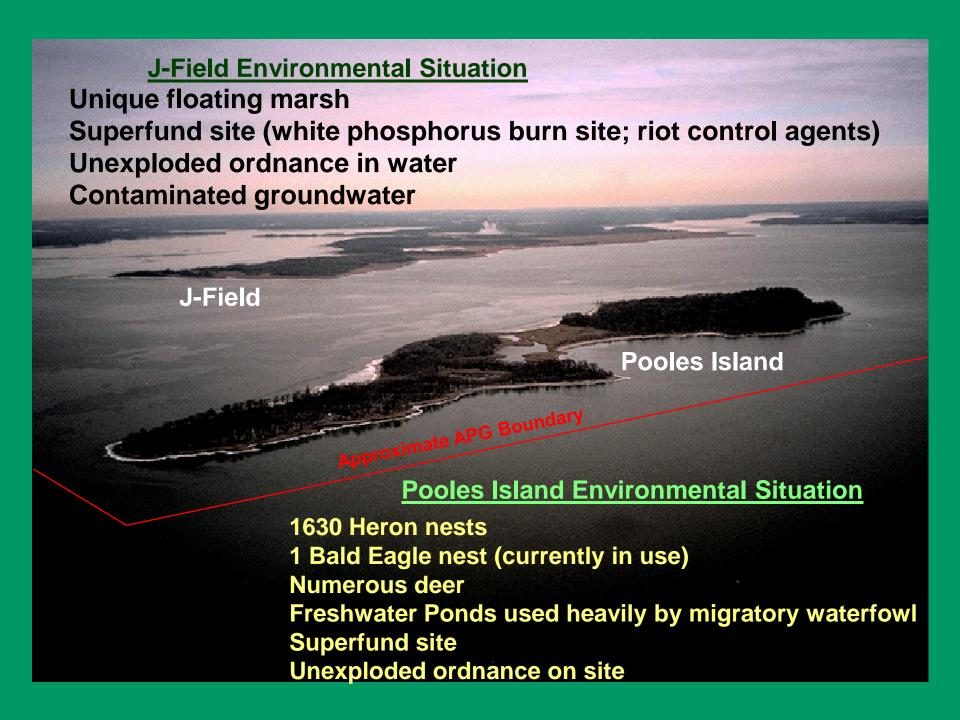
- 3 to 30 million rounds of "UXO" in the water
- located throughout APG-controlled area
- limited technology for underwater searches
- potential safety hazard without removal
- no approved remediation standard
- potential liability if not removed
- costly to remove and dispose

Dredged Material Placement Search Involving APG

- active search for sites since 1992
- 18 concepts proposed
- no consensus due environmental tradeoffs
- 1 proposed demonstration site impractical
- another proposed demonstration site halted by unexploded ordnance issues

Initial APG Beneficial Use Concepts





Current Pooles Island Issues

- Bald Eagle nest
- Great Blue Heron rookery (1630 nests)
- nontidal wetlands
- preferred spawning bottom types (cobble and gravel)
- possible shortnose sturgeon habitat
- oldest lighthouse on Bay (recently restored)
- military missions (e.g., swim testing)
- on national priority list (Superfund)
- unexploded ordnance (UXO)
- narrowest part of Bay potential hydrodynamic impacts
- many species use area to north as nursery

END