NEW JERSEY BACK BAYS COASTAL STORM RISK MANAGEMENT FEASIBILITY STUDY

PHILADELPHIA, PENNSYLVANIA

APPENDIX A

March 2019





Table of Contents

A-1)	EXISTING CSRM STUDIES, REPORTS, PROJECTS, ACTIONS AND PROGR	(AIMS 1
Fe	deral Efforts	1
Sta	ate Efforts	2
No	n-Governmental Organization Efforts	3
A-2)	REGION SPECIFIC PLANNING PROBLEMS	15
Со	astal Lakes Region	15
Sh	ark River Region	15
No	orth Region	15
Се	entral Region	16
So	uth Region	16
A-3)	ALTERNATIVE PLAN SCREENING MATRIX AND MAPS	18
A-5)	FOCUSED ARRAY COMPARISON MATRIX	27
A-6)	NJBB STUDY AREA MUNICIPALITY INFORMATION	32
A-7)	REFERENCES	36
List	t of Figures	
Figur	re 1. NJBB Study Area, USACE Projects	4
Figur	re 2: NJBB Study Area, Department of Interior Projects	6
Figur	re 3; NJBB Study Area, State Projects	12
Figur	re 4: Municipalities in the State of New Jersey	32
List	t of Tables	
Table	e 1: NJBB Study Area, USACE Projects	5
Table	e 2: NJBB Study Area, Department of Interior Projects to Accompany Figure 2	7
Table	e 3: NJBB Study Area, Department of Interior Projects	9
Table	e 4; NJBB Study Area, State Projects	13
Table	e 5: NJBB Study Area, Local, NGO, and Academic Projects	14
	e 6: Alternative Screening Matrix	
Table	e 7: Focused Array Comparison Matrix	28
Table	e 8: NJBB CSRM Feasibility Study Municipalities by Region	33

A-1) EXISTING CSRM STUDIES, REPORTS, PROJECTS, ACTIONS AND PROGRAMS

Coastal storm risk is managed along the Atlantic Ocean coast of New Jersey by a number of Federal CSRM projects. However, the NJBB study area is presently exposed to significant coastal/tidal flood risk, due to the scattered number of constructed Federal (Figure 1 and 2, Table 1 2 and 3) and State (Figure 3; Table 4 and 5) coastal storm risk management projects thus resulting in non-comprehensive coastal flooding risk management.

Federal Efforts

The U.S. Department of the Interior received \$360 million in appropriations for mitigation actions to restore and rebuild national parks, national wildlife refuges, and other Federal public assets through resilient coastal habitat and infrastructure. The full list of funded projects can be found at http://www.nfwf.org/hurricanesandy/Documents/doi-projects.pdf.

In August 2013, the Department of the Interior (DOI) announced that USFWS and the National Fish and Wildlife Foundation (NFWF) would assist in administering the Hurricane Sandy Coastal Resiliency Competitive Grants Program, which will support projects that reduce communities' vulnerability to the growing risks from coastal storms, SLC, flooding, erosion, and associated threats through strengthening natural ecosystems that also benefit fish and wildlife (NFWF 2013). The Hurricane Sandy.

Coastal Resiliency Competitive Grants Program will provide approximately \$100 million in grants for over 50 proposals to those states that were affected by Hurricane Sandy. States affected is defined as those states with disaster declarations as a result of the storm event. The grants range from \$100,000 to over \$5 million and were announced on June 16, 2014. More information on the program can be found at www.nfwf.org/HurricaneSandy.

In 2018, the National Fish and Wildlife Foundation and National Oceanic and Atmospheric Administration (NOAA) commenced a partnership that will restore, increase and strengthen natural infrastructure to protect coastal communities, while also enhancing habitats for fish and wildlife. This National Coastal Resilience Fund will invest up to \$30 million in the restoration or expansion of natural features such as coastal marshes and wetlands, dune and beach systems, oyster and coral reefs, mangroves, forests, coastal rivers, and barrier islands that help minimize the impacts of storms, rising sea levels and other extreme events on nearby communities and infrastructure.

More information is available at https://www.nfwf.org/coastalresilience/Pages/home.aspx.

HUD has allocated approximately \$13 billion for recovery actions, including Rebuild by Design, to rebuild areas affected by Hurricane Sandy through the Community Development Block Grant Program (CDBG), with an additional \$2.5 billion identified for future allocation upon approval of the amendments to the State and City Disaster Recovery Plans. In the State of New Jersey, \$3.79 billion of CDBG funds were made available for areas affected by Hurricane Sandy, with an additional \$881 million identified for future allocation upon approval of the amendment to the State and City Disaster Recovery Plans. More information is available at www.hud.gov/sandy.

State Efforts

The New Jersey Department of Environmental Protection Division of Coastal Engineering (the administers non-Federal Sponsor) the NJ Shore Protection Program. New Jersey's Shore Protection Program was created through state legislation, to provide for the protection of life and property along the coast, preserve the vital coastal resources of New Jersey, and maintain safe and navigable waterways throughout the state. The Division of Coastal Engineering is responsible for administering this program throughout the state using the \$25,000,000 annual appropriation from the Shore Protection Fund. Approximately \$20 million of the \$25 million per year is dedicated to cost-share matches for federal USACE projects and state/Local shore protection projects.

The NJ Office of Emergency Management has produced the State of New Jersey Hazard Mitigation Plan (State of New Jersey 2012) that details the risk to population and infrastructure from flooding, coastal storm damage, sea level change, and other factors. The localities have also produced similar plans, which are regularly updated. The New Jersey Department of Environmental Protection is the state's primary point of contact for CSRM and flood risk management laws and programs for the State of New Jersey.

The New Jersey Department of Community Affairs (NJDCA) Action Plan/NJ Community Development Block Grant (CDBG) Disaster Recovery Plan (NJDCA, 2014) is part of the process to allocate HUD CDBG Disaster Recovery funds to rebuild areas affected by Hurricane Sandy. This plan quantifies the level of damage known thus far based on current data and describes New Jersey's plan for spending the \$3,290,000,000 Community Disaster Block Grant Disaster Recovery (CDBG-DR) funds, which HUD allocated to New Jersey as part of its initial \$5,400,000,000 fund allocation. To address New Jersey's housing needs, the state will undertake a number of initiatives including: (1) Providing funding assistance for reconstruction and rehabilitation programs that focus primarily, but not exclusively, on low and moderate income households; (2) developing adequate, storm-resistant housing that will meet building standards and incorporate mitigation measures, including green technologies, where feasible and/or housing elevations, which may require construction to FEMA's Advisory Base Flood Elevation maps; (3) providing resettlement and re-occupancy incentives to homeowners contemplating selling or abandoning their homes post-storm; (4) developing affordable rental housing across household income levels, with a focus on serving low and moderate income households and priority given to the nine counties identified by HUD as most impacted by the storm.

Several State of New Jersey universities were tasked with analyzing vulnerable storm affected regions in order to identify structural, non-structural, and natural flood mitigation solutions and strategies. Broad applicability to other regions of the state with similar risk profiles is also being considered in these evaluations. Final reports of these studies are still under development. Draft reports made available in May 2014 are summarized below.

The beneficial use of dredged material to identify and restore wetlands for coastal flood mitigation in Barnegat Bay was analyzed by Richard Stockton College (Stockton College, 2014). This report discusses that there is a need to beneficially reuse dredged material since existing capacity at placement sites is limited and many state channels are shoaled as a result of Hurricane Sandy. As a result, there is a sufficient amount of dredged material for marsh edge restoration projects within Barnegat Bay that has the potential to reduce coastal storm surge and wave damage to communities along the Barnegat Bay shoreline.

Rutgers also identified flood risk reduction strategies for Barnegat Bay (Rutgers, 2014). Existing strategic solutions are reviewed, and new strategic solutions are presented which can be further applied to areas with similar field conditions. These solutions include new and enhanced bulkheads and concrete flood walls with movable panels/parts to increase structure height, levees with culvert/pipe with check valve, elevation of residences and roadways as well as consideration of sluice gates, flood gates and pump stations. A Framework for Coastal Flood Risk Reduction is also provided which addresses both short-term as well as more regional long-term solutions. These efforts are considered for five municipalities including Point Pleasant Borough, Brick Township, Toms River Township, Stafford Township and Little Egg Harbor Township.

The Rutgers Climate Change Adaptation Alliance developed a report titled "Resilience: Preparing New Jersey for Climate Change," which identifies steps to be taken towards the goal of developing policy recommendations to enhance climate change preparedness.

The New Jersey Living Shorelines Program has been developed to encourage and effectively implement New Jersey-appropriate living shorelines and related natural and nature-based infrastructure methodologies and policies tailored to New Jersey's coastal environment. The program addresses (1) excessive shoreline erosion and SLC causing the loss of beneficial natural areas and related habitat and (2) the adverse impacts of traditional "hard" structural-only stabilization in order to protect/enhance natural systems that will provide resilient ecological and economic protection/mitigation for the expected changes due to future coastal shoreline impacts.

Non-Governmental Organization Efforts

The Barnegat Bay Partnership (BBP) continues to advance the principles of the Delaware Estuary Living Shoreline Initiative by inventorying living shoreline opportunities towards building coastal wetland resilience for Barnegat Bay (PDE, 2013). The BBP also discusses restoration and recovery principles for coastal resilience in Barnegat Bay in a document titled 'Building a Resilient Barnegat Bay' (http://bbp.ocean.edu/).

Structures of Coastal Resilience (SCR) is a Rockefeller Foundation supported project dedicated to studying and proposing resilient designs for urban coastal environments in the North Atlantic region. The Princeton team favors an approach to resilience that considers non-structural strategies, including elevating houses and infrastructure, which anticipates rising sea levels and calibrates wetland migration to create a livable future in the back bay of Atlantic City.



New Jersey Back Bays Study Federal (USACE) Projects



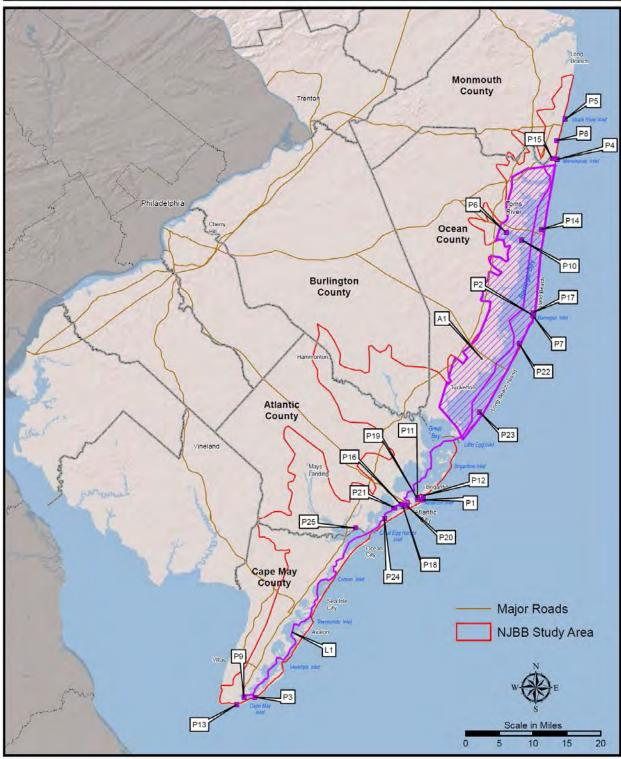


Figure 1. NJBB Study Area, USACE Projects

Table 1: NJBB Study Area, USACE Projects

USACE Projects	and Studi	es in NJBB Study Area	
Project Type	Map ID	Project Name	Phase
Existing USACE	Projects		
NV	P1	Absecon Inlet	N
NV	P2	Barnegat Inlet	N
NV	P3	Cold Spring (Cape May) Inlet	N
NV	P4	Manasquan Inlet	N
NV	L1	New Jersey Intracoastal Waterway	N
NV	P5	Shark River Inlet	N
NV	P6	Toms River	N
General Investig	ations Stu	dies	
NV/CSRM/RSM	P7	Barnegat Inlet Regional Sediment Management	S
ER	A1	Barnegat Bay Watershed Study	S
ER/RSM	L1	New Jersey Intracoastal Waterway Feasibility Study	\$ \$ \$ \$
ER/CSRM	P8	Wreck Pond Watershed, Monmouth County, NJ	S
Continuing Auth	orities Pro	gram Projects and Studies	
CSRM	P9	Cape May City, NJ, Del Ave (Sec14)	S
CSRM	P10	Ocean Gate, NJ (Sec 14)	S C S S S S
CSRM	P11	Snug Harbor, Atlantic City, NJ (Sec 14)	S
CSRM	P12	Brigantine Island, Southern End, NJ (Sec 103)	S
CSRM	P13	Cape May City , NJ, Seawall (Sec103)	S
CSRM	P14	Seaside Park, NJ (Sec 103)	S
NV	P15	Wills Hole Thorofare, Ocean County, NJ (Sec 107)	
ER/RSM	P16	New Jersey Intracoastal Waterway Dredged Hole 34 Restoration (Sec 204)	S
CSRM/RSM	P17	Sedge Island Protection, Ocean County, NJ (Sec 204)	С
CSRM	P18	Chelsea Heights, Atlantic City, NJ, (Sec 205)	S
CSRM	P19	Massachusetts Avenue, Flood Risk Mgmt., Atlantic City, NJ (Sec 205)	S
CSRM	P20	Sunset Avenue, Atlantic City, NJ, (Sec 205)	S
CSRM	P21	Ventnor, NJ, Back Bay Bulkheads, (Sec 205)	S
ER/RSM	P22	Environmental Restoration of Dredged Hole #6 (Sec 1135)	С
ER/RSM	P23	Mordecai Island (Sec 1135)	S
CSRM	P24	Margate City, NJ	S
CSRM	P25	Somers Point City, NJ	S
Initiatives			
ER/CSRM		Systems Approach to Geomorphic Engineering (SAGE): Barnegat Bay	S
Project Type		Phase	•
CSRM = Coastal ER = Ecosystem NV = Navigation RSM = Regional	Restoration	Management C = Initial Construction Completed N = Navigation Maintenance S = Study	

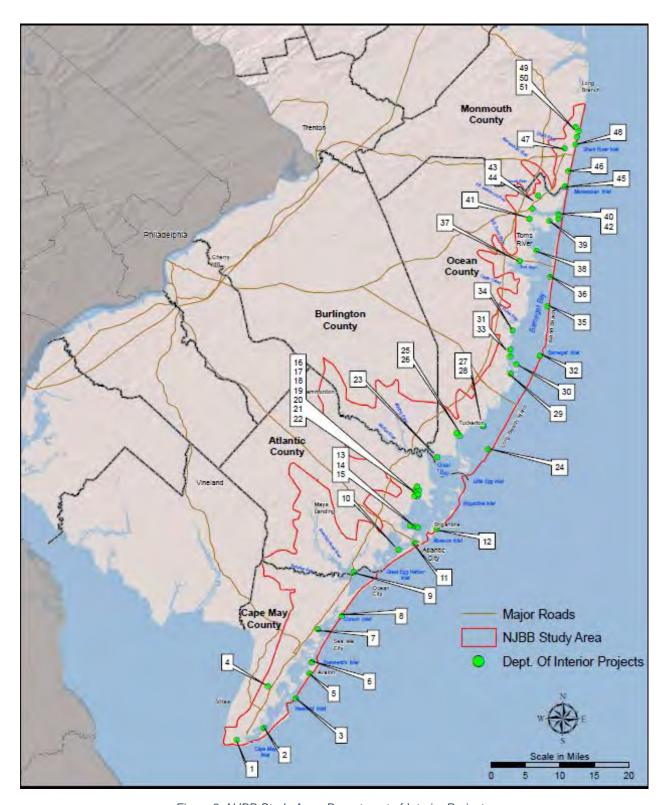


Figure 2: NJBB Study Area, Department of Interior Projects

Table 2: NJBB Study Area, Department of Interior Projects to Accompany Figure 2

MAP- ID	AGENCY	PROJECT
1	NJDEP - Office of Nat. Resc. Restoration	Higbee Beach Wildlife Management Area Restoration Project
2	Environmental Law Institute	Local Government Implementation of Coastal Resilience Tools
3	New Jersey Audubon Society	Beach Restoration at Southern Seven Mile Island, New Jersey
4	Conserve Wildlife Foundation of NJ, Inc.	Enhancing and Protecting Vernal Pools in New Jersey
5	NJDEP - Office of Nat. Resc. Restoration	Beneficial Reuse of Dredge Material to Restore Salt Marshes
6	The Nature Conservancy	Regional assessment of natural infrastructure projects
7	University of Massachusetts	Initiative for Climate Extremes
8	Rutgers University	Regional Vulnerability Assessment
9	City of Ocean City, NJ 08226	Restore Damaged Wetlands on Islands in Great Egg Harbor Bay
10	Princeton University	Ventnor NJ Wetland & Comm. Coastal Resiliency Assessment
11	The Nature Conservancy, New York	Northeastern Marsh Elevation Monitoring Cooperative
12	City of Brigantine, New Jersey	Brigantine Island Sand Back-Passing
13	Princeton	Atlantic City NJ Strategies and Design
14	Princeton	Atlantic City NJ Hurricane Storm Surge Hazards Assessment
15	Princeton	Atlantic City NJ Local Sea Level Rise Projections
16	The Richard Stockton College of NJ	Beach Replenishment Effects on Downdrift Habitats
17	Polistes Foundation, Inc.	Chemical Contaminants in Piping Plover Eggs and Prey (NJ)
18	University of Louisiana at Lafayette	Prioritizing Reforestation Efforts in Maritime Forests
19	Rutgers, The State University of NJ	A reference site to assess resilience of salt marsh restoration
20	NJDEP	NJ Tidal Wetlands: Resilient and Sustainable into the Future
21	Rutgers, The State University of NJ	Develop a Protocol, Monitor & Assess Bay Shoreline Changes
22	University of Delaware	Assessing coastal restoration for black duck resiliency
23	NJ Dept. of Environmental Protection	Mullica River/Great Bay Oyster Enhancement and Restoration
24	Mordecai Land Trust	The Mordecai Island Coastal Wetlands Restoration Project
25	NJDEP	Improve Estuarine Water-Quality and Ecological Resiliency
26	Little Egg Harbor Township	Marsh Restoration and Replenishment, Little Egg Harbor NJ
27	NJ Dept. of Environmental Protection	Barnegat Bay Shellfish Resource Restoration Education.
28	NERACOOS	Improving Access and Usability of Storm-Related Data
29	Barnegat Bay Partnership	Resiliency assessment of sea nettle blooms in Barnegat Bay.
30	Drexel University	Lessons from Hurricane Sandy:
31	The Leatherback Trust	Impact of Hurricane Sandy on Barnegat Bay, New Jersey
32	NJDEP	Building Ecological Solutions to Coastal Community Hazards
33	Partnership for the Delaware Estuary, Inc.	Living Shorelines & Marsh Futures for Coastal Resilience
34	Clean Ocean Action	Regional Dredged Material Mgmt. Plan for Barnegat Bay
35	University of Massachusetts, Amherst	Enhancing Resiliency of Streams and Transportation Systems
36	The Nature Conservancy	Building a More Resilient Northeast Coast to Reduce Risk
37	Barnegat Bay Partnership	Long Swamp Creek (NJ) â€' Flood Mitigation Assessment

38	New Jersey Institute of Technology	Living With Water: Resiliency Assessments/Designs/Projects
39	Township of Middletown	Monmouth-Ocean Storm Resiliency(New Jersey)
40	The Trust for Public Land	Converting a Marina to Natural Buffer at Mantoloking Bridge
41	Township of Brick	Township of Brick Cherry Quay Pond Restoration Project
42	Montclair State University	Developing Resilience in SAV Habitats through Restoration
43	Brick Township Municipal Utilities Authority	Building the Resiliency of a Coastal New Jersey Water Supply
44	Township of Brick	Township of Brick Coastal Resiliency Assessment & Plan
45	Borough of Manasquan	Deep Creek Salt Marsh Restoration Project
46	NJDEP	Wreck Pond Berm and Living Shoreline to Enhance Resiliency
47	Neptune Township	Shark River Living Shoreline
48	Borough of Bradley Beach	Fletcher and Sylvan Lakes Habitat Resiliency Restoration
49	Ocean Grove Camp Meeting Association	Ocean Grove Dune Restoration Project
50	HUD	Coastal Commercial Resiliency Financing - Asbury Park
51	Deal Lake Commission	Deal Lake Tributary Stream Restoration and Resiliency Plan

Table 3: NJBB Study Area, Department of Interior Projects

	USACE) Federal Projects and Studies in NJBB		
Project	Project Name	Partner	Phase
Туре	•	Agency/Organization	i ilase
	t of Interior – Hurricane Sandy Coastal Resilien		
CSRM/ER	Atlantic City Living Shoreline Project	NJDEP –Office of Coastal	S
		Land Use and Planning	
CSRM/ER	Brigantine City Living Shoreline Project	NJDEP –Office of Coastal	S
		Land Use and Planning	
CSRM/ER	Upper Township Living Shoreline Project	NJDEP –Office of Coastal	S
		Land Use and Planning	
CSRM/ER	Avalon-Stone Harbor Living Shoreline Project	NJDEP –Office of Coastal	С
		Land Use and Planning	
CSRM/ER	Somers Point City Living Shoreline Project	NJDEP –Office of Coastal	S
		Land Use and Planning	
CSRM/ER	Margate City Living Shoreline Project	NJDEP –Office of Coastal	S
		Land Use and Planning	
CSRM/ER	Beneficial Reuse of Dredge Material to Restore	NJDEP - Office of Natural	U
	Salt Marshes	Resource Restoration	
CSRM/ER	Restoring Over One Hundred Wetland Acres in Great Egg Harbor Bay (NJ)	City of Ocean City, NJ 08226	S
CSRM/ER	Replenishing Little Egg Harbor's Marshes and Wetlands (NJ)	Little Egg Harbor Township	S
CSRM	Improving Access and Usability of Storm-	Northeastern Regional	S
	Related Data	Association of Coastal Ocean	
		Observing Systems	
		(NERACOOS)	
Other Depa	rtment of Interior Projects		
CSRM/ER	Regional assessment of natural infrastructure projects	The Nature Conservancy	Un
CSRM	Initiative for Climate Extremes	University of Massachusetts	Un
CSRM	Regional Vulnerability Assessment	Rutgers University	Un
CSRM	Ventnor NJ Wetland & Community Coastal	Princeton University	Un
	Resiliency Assessment	,	
CSRM	Northeastern Marsh Elevation Monitoring	The Nature Conservancy,	Un
	Cooperative	New York	
CSRM	Brigantine Island Sand Back-Passing	City of Brigantine, New	Un
		Jersey	
CSRM	Atlantic City NJ Strategies and Design	Princeton	Un
CSRM	Atlantic City NJ Hurricane Storm Surge Hazards	Princeton	Un
	Assessment		
CSRM	Atlantic City NJ Local Sea Level Rise	Princeton	Un
	Projections		
CSRM/ER	Beach Replenishment Effects on Downdrift	The Richard Stockton College	Un
00.1,	Habitats	of New Jersey	
ER	Chemical Contaminants in Piping Plover Eggs and Prey (NJ)	Polistes Foundation, Inc.	Un
ER	Prioritizing Reforestation Efforts in Maritime Forests	University of Louisiana at Lafayette	Un
ER	A reference site to assess resilience of salt	Rutgers, The State University	Un
LN	marsh restoration		UII
ER	NJ Tidal Wetlands: Resilient and Sustainable	of New Jersey NJDEP	Un
	i wii iwai wananas Rasillant ang Nistalnania	LINJUTE	i UN

	-USACE) Federal Projects and Studies in NJBB		
Project	Project Name	Partner	Phase
Type	•	Agency/Organization	
CSRM	Develop a Protocol, Monitor & Assess Bay	Rutgers, The State University	Un
	Shoreline Changes	of New Jersey	.
ER	Assessing coastal restoration for black duck resiliency	University of Delaware	Un
ER	Mullica River/Great Bay Oyster Enhancement	NJ Department of	Un
	and Restoration	Environmental Protection	
ER	The Mordecai Island Coastal Wetlands Restoration Project	Mordecai Land Trust	Un
ER	Improve Estuarine Water-Quality and Ecological Resiliency	NJDEP	Un
CSRM/ER	Marsh Restoration and Replenishment, Little Egg Harbor NJ	Little Egg Harbor Township	Un
ER	Barnegat Bay Shellfish Resource Restoration Education.	NJ Department of Environmental Protection	Un
ER	Resiliency assessment of sea nettle blooms in Barnegat Bay.	Barnegat Bay Partnership	Un
CSRM	Lessons from Hurricane Sandy:	Drexel University	Un
ER	Impact of Hurricane Sandy on Barnegat Bay,	The Leatherback Trust	Un
	New Jersey		
CSRM/ER	Living Shorelines & Marsh Futures for Coastal Resilience	Partnership for the Delaware Estuary, Inc.	Un
CSRM/ER	Regional Dredged Material Management Plan for Barnegat Bay	Clean Ocean Action	Un
CSRM	Enhancing Resiliency of Streams and Transportation Systems	University of Massachusetts, Amherst	Un
CSRM	Building a More Resilient Northeast Coast to Reduce Risk	The Nature Conservancy	Un
CSRM	Long Swamp Creek (NJ) Flood Mitigation Assessment	Barnegat Bay Partnership	Un
CSRM	Living With Water: Resiliency Assessments/Designs/Projects	New Jersey Institute of Technology	Un
CSRM	Monmouth-Ocean Storm Resiliency(New Jersey)	Township of Middletown	Un
CSRM/ER	Converting a Marina to Natural Buffer at Mantoloking Bridge	The Trust for Public Land	Un
CSRM/ER	Township of Brick Cherry Quay Pond Restoration Project	Township of Brick	Un
CSRM/ER	Developing Resilience in SAV Habitats through Restoration	Montclair State University	Un
CSRM	Building the Resiliency of a Coastal New Jersey Water Supply	Brick Township Municipal Utilities Authority	Un
CSRM	Township of Brick Coastal Resiliency Assessment & Plan	Township of Brick	Un
CSRM/ER	Deep Creek Salt Marsh Restoration Project	Borough of Manasquan	Un
CSRM/ER	Wreck Pond Berm and Living Shoreline to Enhance Resiliency	NJDEP	Un
CSRM/ER	Shark River Living Shoreline	Neptune Township	Un
ER	Fletcher and Sylvan Lakes Habitat Resiliency	Borough of Bradley Beach	Un
CSRM	Restoration Coastal Commercial Resiliency Financing - Asbury Park	HUD	Un

Other (non-	USACE) Federal Projects and Studie	s in NJBB	Study Area	
Project	Project Name		Partner	Phase
Type CSRM/ER	Deal Lake Tributary Stream Restoration	n and	Agency/Organization Deal Lake Commission	Un
CONVILIA	Resiliency Plan	ii aiiu	Deal Lake Commission	OII
National Oc	ceanic and Atmospheric Administration	on	l	
	Activity 1: Maintain water level stations collect water level and ellipsoidal data NJ, CT, and RI to refine datum models support hydro and shoreline surveys fr Rhode Island to New Jersey (CO-OPS Activity 2: Establish global positioning observations for determining geodetic ellipsoid relationships at historic tidal g	and in NY, to om). system to	N/A	С
	sites (NGS). Contract topometric-bathymetric LiDAF collection of the shoreline in the highes	R data	N/A	Un
	areas (primarily NY/NJ). Hurricane Sandy caused extensive day the seawater system (part of the lab by and building 74. Site is part of the Nat Service (NPS) Gateway National Recrea. The state of NJ has leases with and leases the NPS Building 74 and N lab. Annex site is proposed on former (burned down in 1985 from arson).	uilding) ional Park eation the NPS J-owned	N/A	Un
Project Typ		Phase		
ER = Ecosy NV = Naviga	astal Storm Risk Management stem Restoration ation ional Sediment Management	U = Unde		

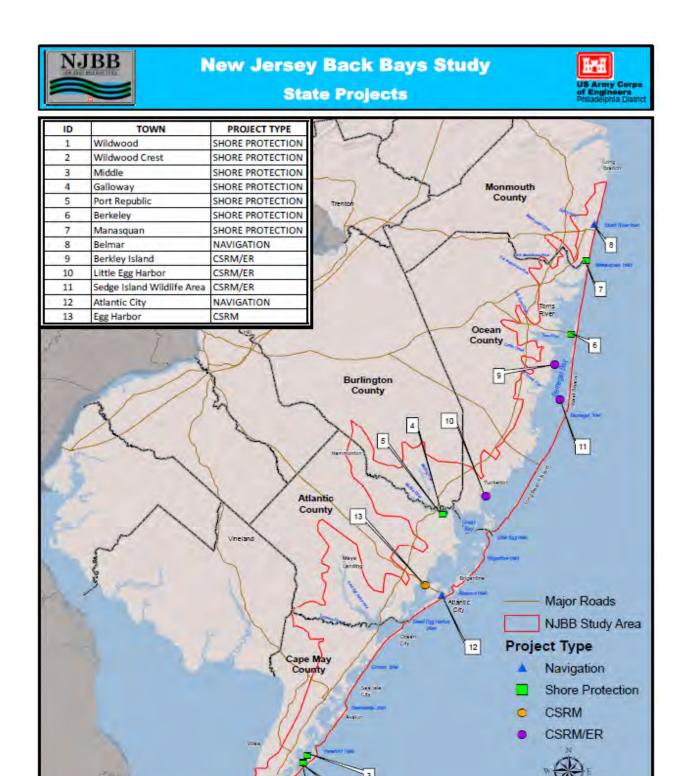


Figure 3; NJBB Study Area, State Projects

10

Table 4; NJBB Study Area, State Projects

State Proje	cts and	Studies in the NJBB Study A	rea				
Project Type	Map ID	Project Name		Phase			
	y Depart	ment of Environmental Prote	ction	•			
CSRM	1	Wildwood		С			
CSRM	2	Wildwood Crest		С			
CSRM	3	Middle		С			
CSRM	4	Galloway		С			
CSRM	5	Port Republic		С			
CSRM	6	Berkeley		С			
CSRM	7	Manasquan		С			
NV	8	Belmar		С			
CSRM		Coastal Vulnerability Index Ma	apping	S			
CSRM/ER	9	Berkley Island County Park Li	ving Shorelines Project	S			
CSRM/ER	10	Little Egg Harbor Blvd Living S	Shorelines Project	S			
CSRM/ER	11	Sedge Island Living Shoreline	es Project	S			
Other State	e Agenc	ies					
CSRM	12	Route 40 Drainage Improvem Jersey Department of Transport	ents, Egg Harbor Township, NJ (New ortation)	S			
NV	13		erway Relocation Feasibility Study (South	S			
Project Ty	ре		Phase				
CSRM = Co	oastal St	orm Risk Management	C = Initial Construction Completed				
ER = Ecosy	stem Re	storation	U = Under Construction				
NV = Navig			N = Navigation Maintenance				
RSM = Reg	jional Se	diment Management	S = Study				
			Un = Unknown				

Table 5: NJBB Study Area, Local, NGO, and Academic Projects

Project Type	Academic Projects and Studies Project Name	-	Phase							
	Municipalities									
CSRM		dows, Snake Road, and South Drive,	S							
	Brick Township	,								
CSRM	Flood Risk Study, Manasquan		S							
CSRM	Flood Valves in Silver Lake, Beln	nar	S							
CSRM	Ocean Outfalls with Tide Valve C	ontrols in Lake Como, Belmar	S							
CSRM	Tide Surge Gate on Shark River,	Belmar	S							
CSRM	Bayside Wave Dissipating Wall, I Valves at Outfalls, Seaside Park	Reduction of Outfalls, Installing Tide Flux	S							
CSRM	Installation of Tideflex Valves on	Outfalls, Neptune Township	С							
CSRM	Replacement of Cape Island Cre		С							
CSRM	Elevation of Sea Isle Blvd, Middle		U							
CSRM		Riverside Drive and upgrading outfalls,	S							
	installing new bulkheads, installin	ng tideflex valves, and elevating portions of								
	S. Concourse, Neptune Township	0								
	ntal Organizations and Academic									
CSRM	Structures of Coastal Resilience (Rockefeller Foundation)	Study, Chelsea Heights, Atlantic City, NJ	S							
CSRM	Economic Vulnerability and Adaptation to Climate Hazards and Climate									
	Change: Building Resilience in the Barnegat Bay Region (Barnegat Bay									
	Partnership and Rutgers Univers	ity)								
CSRM/ER	Tuckerton Living Shorelines Proje	ect (American Littoral Society (ALS))	S							
CSRM/ER	Tuckerton Living Shorelines Proje	ect (The Nature Conservancy)	S							
CSRM/ER	Cattus Island Living Shoreline Pr	oject (Barnegat Bay Partnership (BBP))	S							
CSRM/ER	Good Luck Point Living Shoreline	Project (American Littoral Society)	S							
ER	BBP, Rutgers Institute of Marine	on Project – Good Luck Point Reef (ALS, and Coastal Sciences, ReClam the Bay, aries, Rutgers Cooperative Research and	С							
ER	Little Egg Harbor Eelgrass Resto	ration (USFWS, BBP, Jacques Cousteau serve, Forsythe National Wildlife Refuge, Station)	С							
ER/CSRM/RSM		al to Restore Wetlands for Coastal Flood	S							
CSRM		ves for Barnegat Bay (Stevens Institute of	S							
CSRM		on for Vulnerable Coastal Populations University)	S							
Project Type	, J , J , J , J , J , J , J , J , J , J	Phase								
CSRM = Coastal ER = Ecosystem NV = Navigation	Storm Risk Management Restoration Sediment Management	C = Initial Construction Completed U = Under Construction N = Navigation Maintenance S = Study Un = Unknown								

A-2) REGION SPECIFIC PLANNING PROBLEMS

The New Jersey Back Bays study area has been divided into five regions with relative hydraulic independence. However, within each region all of the inlets are interdependent, with project performance requiring the closure of all inlets to maintain a reasonable level of stage height reduction during coastal storm events. Region-specific planning problems and opportunities have been identified and used to develop potential measures and alternative plans appropriate to each area. An overview of the similarities and differences between the regions is presented in the following paragraphs.

Coastal Lakes Region

This region includes two discontinuous segments separated by the Shark River Region, which is discussed in the following paragraph. The Coastal Lakes region is almost entirely urbanized and includes all or portions of fifteen municipalities and eight coastal lakes in Monmouth County. None of the lakes is presently connected to the Atlantic Ocean via a tidal inlet; however, 19th Century mapping shows that the lakes at the time were in fact small tidal estuaries, with each inlet subsequently closed by natural or human actions. Most of the lakes have some form of water level management that allows high lake levels to be reduced by discharge to the ocean. For example, Lake Takanassee drains to the Atlantic Ocean under "normal" tidal conditions through a buried culvert that is controlled by a tide gate. Because there are no tidal inlets connected to these lakes, they are subject to a different type of flood risk and will consequently require an alternate method of analysis. Potential flood pathways for these lakes include fluvial (precipitation) flooding, ocean wave and storm surge overtopping of the barrier beach, and ocean storm surge flooding that "backs up" from the ocean into the lake through the underground drainage conduits.

Shark River Region

The Shark River Region includes the Shark River estuary and all or portions of seven highly urbanized municipalities in Monmouth County. This region experienced some of the highest storm surge elevations within the study area during Hurricane Sandy. The storm flooding problem is principally related to the ability of elevated ocean water levels to pass through Shark River Inlet and inundate the adjoining land areas. Under ordinary tidal conditions, this is an isolated hydraulic reach; there is no tidal connection between the Shark River estuary and the Manasquan Inlet estuary to the south.

North Region

The north region of the New Jersey Back Bays Study Area extends from Manasquan Inlet and the Manasquan River Estuary south to Little Egg Harbor Inlet and the Mullica River/Great Bay estuary. This is the largest region established for the New Jersey Back Bays analyses. It covers about 510 square miles and includes all or portions of 45 municipalities in Ocean, Burlington, and Atlantic Counties.

The boundaries of the North Region were chosen to reflect the relatively lower 1 percent AEP flood elevations within this zone compared to areas north and south of it. The lower flood elevations are due to the fact that there are only three inlets – Manasquan, Barnegat, and Little Egg – along a 45-mile long segment of the NJ coast. These three inlets are the only connections between the Atlantic Ocean and the large shallow back bays that include Barnegat Bay, Manahawkin Bay, Little Egg Harbor, and Great Bay. This contrasts with the much closer average spacing between inlets in the Central and Southern regions discussed in subsequent paragraphs.

The shorelines on the east side of the back bays, along the barrier spit extending from Manasquan Inlet to Barnegat Inlet and along Long Beach Island, are fully developed. The two exceptions to this generalization include the nine mile-long reach occupied by Island Beach State Park and the three mile-long Holgate Spit at the southwest end of Long Beach Island. Both of these areas are either State or Federal protected land and are unlikely to ever be developed.

In contrast to the eastern shoreline of the back bays, the western shoreline, which is attached to the mainland of New Jersey, is much more heterogeneous. This area is characterized by medium density single family homes surrounded by back bay wetlands. There are numerous "finger canal" communities, many of which were developed in the period following World War II by bulkheading, dredging, and filling in what were previously tidal wetlands. One example is Beach Haven West in Stafford Township, Ocean County. This community has about 50 miles of bulkheaded residential shoreline and about 5,000 residential structures. In between the finger canal communities are more extensive reaches of back bay shoreline with little or no development. These areas typically consist of intertidal marsh/wetlands.

Central Region

The Central Region extends from Little Egg Inlet south to Corson Inlet, with an area of about 300 square miles and all or portions of 21 municipalities in Atlantic and Cape May Counties. The ocean shoreline length of this region is about 27 miles and includes five tidal inlets: Little Egg, Brigantine, Absecon, Great Egg, and Corson. The relatively shorter distance between inlets compared to those of the North Region makes the back bays of this reach susceptible to relatively higher 1% AEP storm surge elevations.

As in the North Region, the back bay shorelines of the barrier islands are essentially fully developed with medium density residential and business infrastructure. However, the western (mainland) shorelines of the Central Region are significantly less densely developed than is the case in the North Region.

South Region

The South Region extends from Corson Inlet south and west around Cape May Point to the west end of the Cape May Canal, with an area of about 140 square miles. All or portions of 16 municipalities are included in the region, all of which are part of Cape May County. There are five inlets that connect this region to the Atlantic Ocean and Delaware Bay. They include Corson, Townsends, Hereford, and Cape May Inlets and the western entrance to the Cape May Canal on Delaware Bay. The South Region is similar to the Central region in that the most extensive and dense development is along the west (back bay) side of the barrier islands, with relatively less dense development on the mainland side of the back bays. The 1% AEP storm surge elevations

in the South Region are North Region.	comparable to	those in the	Central Region	, and larger tha	an those in the

A-3) ALTERNATIVE PLAN SCREENING MATRIX AND MAPS

This section includes the screening matrix which shows the results of the alternative plan screening process discussed in Chapter 10. Plan Formulation Process of the Main Report (Table 6). An iterative screening of each of the 51 alternatives was performed for this draft report based on the NED, OSE and EQ systems of accounts as identified in ER 1105-2-100. Pass/Fail and Ranking for the NED and the EQ systems of accounts are provided, with summary values in the rightmost columns. Alternatives are screened for the Shark River, North, Central and South regions of the study area.

	Screened out for further consideration d Alternative with Highest AANB (NED M Alternative with Lowest Environmental	Jaximized)															
	Alternative with lowest Residual Risk			1													
												System of Account	s			Summa	m. Do
		Natio	onal Economic Development	t (NED)					Envrion	mental Qua	dity			Other Social Effects (OSE)		Summa	Iy Ka
t	ernative Screening Matrix	Initial Construction	Average Annual Net Benefits	BCR	Residual Damages	PARKET	NED Pass/Fai	EQ Inde	100000000000000000000000000000000000000	EQ Pass/Fai	Cultural Resources	Nuisance Flooding	Social Risk and Vulnerability	Infrastructure Exposure	Community Cohesion	Screene NED Rank	d I
R	Regions			4		1											_
	All Perimeter	\$5,229,000,000	\$457,000,000	2.6	53%	1	Pass	2.9	2	Pass	Unknown	Floodwalls and Levees would reduce innundation during higher frequency events	No coastal storm risk management is provided to vulnerable communites on the mainland	Exposure of critical infrastructure and evacuation routes is lessened on the barrier islands	Potential for reduction in bayside views and access by floodwalls. Real estate easements required to construct walls.	1	1
	All Non-Structural	\$7,075,000,000	\$190,000,000	1.7	71%	4	Pass	4.2	1	Pass	Unknown	No reduction in innudation during higher frequency events	There is risk that evelating structures might creat a false sense of security during a storm event reducing compliance with evacuation orders. People sheltering in place could increase both their personal risk and the risk to emergency	e No reduction of exposure of critical infrastructure and evacuation routes	Residual risk to infrastructure and properties that don't qualify for elevation could reduce the robustness of coastal communities. Additionally, there might be community opposition to selective elevating of structures and the needed real estate easements.	2	
	No Action	\$0	\$0	N/A	100%	N/A	N/A	4.3	N/A	N/A	N/A	No reduction in innudation during higher frequency events	No coastal storm risk management is provided to vulnerable communities in the study area	No reduction of exposure of critical infrastructure and evacuation routes	Continued Sea Level Rise will increase the damages from coastal storms in the future putting people and property at risk.	N/A	N
	All Closed	\$21,485,000,000	\$146,000,000	1.1	6%	5	Pass	1.3	4	Fail	Unknown		Sterm surge barriers will manage risk from low frequency coastal storms, but will not address the risk to communities from higher frequency events.	Exposure of critical infrastructure and evacuation e routes is lessened during low frequency events.	As of now, the full extent of the indirect impacts of a storm surge barrier are not understood. There is risk that these structures could result in environmental degradation, which can have negative impacts on the recreational and aquaculture industries in the study area. However, atom surge barriers will reduce coastal storm risk in mainland communities during low frequency events when the barrier i closed.	N/A	4
	All Closed Less One	\$15,457,000,000	\$276,000,000	1.3	22%	3	Pass	1.8	3	Fail	Unknown	from low frequency coastal storms, but	Storm surge barriers will manage risk from low frequency coastal storms, but will not address the risk to communities from higher frequency events.	Exposure of critical infrastructure and evacuation e routes is lessened during low frequency events.	As of now, the full extent of the indirect impacts of a storm surge barrier are not understood. There is risk that these structures could result in environmental degradation, which can have negative impacts on the recreational and aquaculture industries in the study area. However, storm surge barriers will reduce coastal storm risk in mainland communities during low frequency events when the barrier i closed.	N/A	2
•	k River		*														
	All Non-Structural	\$23,000,000	\$286,000	1.3	88%	1	Pass	4.2	1	Pass	Unknown	No reduction in innudation during higher frequency events	There is risk that elevating structures might creat a false sense of security during a storm event reducing compliance with evacuation orders. People sheltering in place could increase both their personal risk and the risk to emergency	e No reduction of exposure of critical infrastructure and evacuation routes	Residual risk to infrastructure and properties that don't qualify for elevation could reduce the robustness of coastal communities. Additionally, there might be community opposition to selective elevating of structures and the needed real estate easements.	1	
	All Perimeter	\$512,000,000	-\$22,000,000	0.1	62%	2	Fail	3.8	2	Pass	Unknown	Floodwalls and Levees would reduce numidation during higher frequency events	No coastal storm risk management is provided to vulnerable communities on the mainland	Exposure of critical infrastructure and evacuation routes is lessened	Potential for reduction in bayside views and access by floodwalls. Real estate easements required to construct walls.	N/A	-
	All Closed	\$591,000,000	-\$27,000,000	0.2	37%	3	Fail	2.3	3	Pass	Unknown		Sterm surge barriers will manage risk from low frequency coastal sterms, but will not address the s risk to communities from higher frequency events.	Exposure of critical infrastricture and evacuation eroutes is lessened during low frequency events.	As of now, the full extent of the indirect impacts of a storm surge barrier are not understood. There is risk that these structures could result in environmental degradation, which can have negative impacts on the recreational and aquaculture industries in the study area. However, storm surge barriers will reduce coastal storm risk in	N/A	3

North Region (Manasquan to Little Egg	Inlet)															
All Cosed Less Little Egg + Non- Structural	\$3,838,000,000	\$160,000,000	1.8	34%	1	Pass	1.8	5	Pass	Unknown	Storm surge barriers will manage risk from low frequency storms in the area of influence around Manasquan and Barnegat inlets, but will not address the risk to communities from higher frequency events.	Storm surge barriers will manage risk from low frequency coastal storms, but will not address the risk to communities from higher frequency events. There is risk that elevating structures might create a false sense of security thring a storm event reducing compliance with evacuation orders around Tuckerton. People sheltering in place could increase both their personal risk and the risk to emergency responders.	exposure of critical infrastructure and ovacuation routes is lessened around Manasquan and Barnegat Inlets during low frequency events when the storm surge barrier is closed. However, infrastructure is vulnerable in the southern vincinity of Tuckerton where	As of now, the full extent of the indirect impacts of a storm surge barrier are not understood. There is risk that these structures could result in environmental degradation, which can have negative impacts on the recreational and aquaculture industries in the study area. However, storm surge barriers will reduce coastal storm risk in mainland communities during low frequency events when the barrier is closed. Residual risk to infrastructure and properties that don't qualify for elevation could reduce the rebustness of coastal communities. Additionally, there might be community opposition to selective elevating of structures and the needed real estate easements.	1	5
E.1 All Closed Less Little Egg	\$2,549,000,000	\$154,000,000	2.0	44%	2	Pass	1.8	5	Pass	Unknown	Storm surge barriers will manage risk from low frequency storms in the area of influence around Manasquan and Barnegat inlets, but will not address the risk to communities from higher frequency events.	Storm surge barriers will manage risk from low frequency coastal storms, but will not address the risk to communities from higher frequency events. No coastal storm risk management is implemented in the vicinity of Tuckerton.	Exposure of critical infrastructure and evacuation routes is lessened around Manasquan and Barnegat Inlets during low frequency events when the storm surge barrier is closed. However, infrastructure is vulnerable in the southern vincinity of Tuckerton	As of now, the full extent of the indirect impacts of a storm surge barrier are not understood. There is risk that these structures could result in environmental degradation, which can have negative impacts on the recreational and aquaculture industries in the study area. However, storm surge barriers will reduce coastal storm risk in mainland communities during low frequency events when the barrier is closed. The ommission of coastal storm risk management in the vicinity of Tuckerton could have a negative impact on this community in the future	2	5
All Closed Less Little Egg + Non- Structural + LBI Perimeter	\$4,776,000,000	\$136,000,000	1.5	27%	.3	Pass	1.8	6	Pass	Unknown	Storm surge barriers will manage risk from low frequency storms in the area of influence around Manasquau and Barnegat inlefs, but will not address the risk to communities from higher frequency events. Southern LBI will experience less nusiance flooding due to the construction of a floodwall.	during a storm event reducing compliance with	Exposure of critical infrastructure and evacuation routes is lessened around Manasquan and Barnegat Inlets during low frequency events when the storm	As of now, the full extent of the indirect impacts of a storm surge barrier are not understood. There is risk that these structures could result in environmental degradation, which can have negative impacts on the recreational and aquaculture industries in the study area. However, storm surge barriers will reduce coastal storm risk in mainland communities during low frequency events when the barrier is closed. Residual risk to infrastructure and properties that don't qualify for elevation could reduce the robustness of coastal communities. Additionally, there might be community opposition to selective elevating of structures and the needed real estate easements. In southern LBI, there is potential for reduction in bayside views and access by floodwalls. There will also likely be difficulties in obtaining real estate easements required to construct walls.	3	6
3A All Non-Structural	\$3,629,000,000	\$69,000,000	1.5	63%	5	Pass	4.2	1	Pass	Unknown	No reduction in innudation during higher frequency events	There is risk that evelating structures might create a false sense of security during a storm event reducing compliance with evacuation orders. People sheltering in place could increase both their personal risk and the risk to emergency	No reduction of exposure of critical infrastructure and evacuation routes.	Residual risk to infrastructure and properties that don't qualify for elevation could reduce the robustness of coastal communities. Additionally, there might be community opposition to selective elevating of structures and the needed real estate easements.	4	1
3D All Perimeter Less Island Beach + Non - Structural	\$3,899,000,000	\$65,000,000	1.4	61%	7	Pass	2.9	2	Pass	Unknown	No reduction in innudation during higher frequency events, except along the Manasquan North floodwall.		No reduction of exposure of critical infrastructure and evacuation routes, except along the Manasquan North Floodwall.	Residual risk to infrastructure and properties that don't qualify for elevation could reduce the robustness of coastal communities. Additionally, there might be community opposition to selective elevating of structures and the needed real estate easements. Along the Manasquan North floodwall, there is potential for reduction in bayside views and access by floodwalls. There will also likely be difficulties in obtaining real estate easements required to construct walls.	5	2
3C All Perimeter Less LBI/ Island Beach	\$462,000,000	\$3,500,000	1.2	95%	8	Pass	2.9	2	Pass	Unknown	No reduction in innudation during higher frequency events, except along the Manasquan North floodwall.	No coastal storm risk management is provided to vulnerable communites south of the Manasquan North Floodwall	No reduction of exposure of critical infrastructure and evacuation routes, except along the Manasquan North Floodwall.	Potential for reduction in bayside views and access by floodwalls. Real estate easements required to construct walls.	6	2
3B All Perimeter	\$6,726,000,000	-\$161,000,000	0.6	50%	10	Fail	3.2	3	Pass	Unknown	Floodwalls and Levees would reduce immedation during higher frequency events	No coastal storm risk management is provided to vulnerable communities on the mainland	Exposure of critical infrastructure and evacuation routes is lessened on the barrier islands	Along the Manasquan North floodwall, there is potential for reduction in bayside views and access by floodwalls. There will also likely be difficulties in obtaining real estate easements required to construct	N/4	3
All Closed Less Little Egg + Holgate Closure	\$5,925,000,000	\$67,000,000	1.2	21%	6	Pass	1.2	7	Fail	Unknown	Storm surge barriers will manage risk from low frequency storms, but will not address the risk to communities from higher frequency events.	Storm surge barriers will manage risk from low frequency coastal storms, but will not address the risk to communities from higher frequency events. No coastal storm risk management is implemented south of the Holgate Bay Closure. However, there is minimal social vulnerability an expsoure in this area.	Exposure of critical infrastructure and evacuation routes is lessened during low frequency events when the storm surge barrier is closed.	As of now, the full extent of the indirect impacts of a storm surge barrier are not understood. There is risk that these structures could result in environmental degradation, which can have negative impacts on the recreational and aquaculture industries in the study area. However, storm surge barriers will reduce coastal storm risk in mainland communities during low frequency events when the barrier is closed.	N/A	7
3F+ (1) No Action or (2) Non- Structural	\$6,355,000,000	\$73,000,000	1.2	17%	4	Pass	1.2	7	Fail	Unknown	Storm surge barriers will manage risk from low frequency storms, but will not address the risk to communities from higher frequency events.	Storm surge barriers will manage risk from low frequency coastal storms, but will not address the risk to communities from higher frequency events. There is risk that evelating structures south of the Holgate Bay Closure might create a false sense of security during a storm event reducing compliance with evacuation orders. People sheltering in place could increase both their personal risk and the risk to emergency responders.	Exposure of critical infrastructure and evacuation routes is lessened during low frequency events when the storm surge barriers are closed.	As or now, me run extent of the monect impacts or a storm surge barrier are not understood. There is risk that these structures could result in environmental degradation, which can have negative impacts on the recreational and aquaculture industries in the study area. However, storm surge barriers will reduce coastal storm risk in mainland communities during low frequency events when the barrier is closed. Residual risk to infrastructure and properties that don't qualify for elevation could reduce the robustness of coastal communities directly south of the Holgate Bay closure. Additionally, there might be community opposition to selective elevating of structures and the	N/J	. 7

	ral Region (Brigantine to Corsons In											Floodwalls and Levees would reduce		Exposure of critical infrastructure and evacuation	Potential for reduction in bayside views and access by floodwalls in		
4D	All Perimeter Less Brigantine non-Structural	\$3,337,000,000	\$378,000,000	3.1	21%	1	Pass	2.9	2	Pass	Unknown	imundation in barrier island (except Brigantine Island) communities during higher frequency events.	a false sense of security during a storm event reducing compliance with evacuation orders in Brigantine, Somers Point, Linwood, Northfield, Pleasantville, and Absecon. People sheltering in place could increase both their personal risk and the risk to emergency responders.	routes is lessened on the barrier islands, except for Brigantine. Infrastructure and evacuation routes remain vunerable on the mainland and Brigantine.	Ocean City and Absecon Island. Real estate easements required to construct walls could be difficult to obtain. Residual risk to infrastructure and properties that don't qualify for elevation could reduce the robustness of coastal communities in Brigantine, Somers Point, Linwood, Northfield, Pleasantville, and Absecon. Additionally, there might be community opposition to selective elevating of structures and the needed real estate easements.	1	
D2	All Perimeter + Non-Structural	\$3,822,000,000	\$368,000,000	2.8	18%	2	Pass	2.9	2	Pass	Unknown	Floodwalls and Levees would reduce innundation in barrier island communities during higher frequency events.	a false sense of security during a storm event	Exposure of critical infrastructure and evacuation routes is lessened on the barrier islands. Infrastructure and evacuation routes remain vunerable on the mainland.	Potential for reduction in bayside views and access by floodwalls in Ocean City, Absecon Island, and Brigantine. Real estate easements required to construct walls could be difficult to obtain. Residual risk to infrastructure and properties that don't qualify for elevation could reduce the robustness of coastal communities in Somers Point, Linwood, Northfield, Pleasantville, and Absecon. Additionally, there might be community opposition to selective elevating of structures and the needed real estate easements.	2	
4C	All Perimeter Less Brigantine	\$2,905,000,000	\$367,000,000	3.2	24%	3	Pass	2.9	2	Pass	Unknown	Floodwalls and Levees would reduce innundation in barrier island communities during higher frequency events.		Exposure of critical infrastructure and evacuation routes is lessened on the barrier islands, except for Brigantine. Infrastructure and evacuation routes remain vunerable on the mainland and Brigantine.	Potential for reduction in bayside views and access by floodwalls in. Ocean City and Absecon Island. Real estate easements required to construct walls could be difficult to obtain. No coastal storm risk management in Brigantine, Somers Point, Linwood, Northfield, Pleasantville, and Absecon could negatively impact those communities.	3	
4B	All Perimeter	\$3,620,000,000	\$361,000,000	2.8	20%	4	Pass	2.9	2	Pass	Unknown	Floodwalls and Levees would reduce imundation in barrier island communities during higher frequency events.		Exposure of critical infrastructure and evacuation routes is lessened on the barrier islands. Infrastructure and evacuation routes remain vunerable on the mainland.	Potential for reduction in bayside views and access by floodwalls in Ocean City, Absecon Island, and Brigantine Island. Real estate easements required to construct walls could be difficult to obtain. No coastal storm risk management in Somers Point, Linwood, Northfield, Pleasantville, and Absecon could negatively impact those communities.	4	
G.8	G5 + South Ocean City Bay Closur	\$5,554,000,000	\$303,000,00	0 1.9	9%		5 Pass	1.8	5	Pass	Unknown	Storm surge barriers and bay closureswill manage risk from low frequency storms in the area of influence around Great Egg Harbor, bu will not address the risk to communities from higher frequency events. Non-structural measures to the north of the Absecon Bay Blvd will reduce risk to structures from muisance flooding, but will not impact other critical infrastructure such as roads.	frequency events. There is risk that elevating structures north of the Absecon Bay Blvd closure might create a false sense of security during a storm event reducing compliance with evacuation orders. Bookle that the right place could increase	events when the stonn surge barrier and bay closures are closed. However, infrastructure is vulnerable when the storm surge barriers are open. The construction of the Absecond Blvd bay closure will elevate Absecon Blvd, which will reduce exposure of the evacuation route to coastal storm risk. North of the bay closure,	As of now, the full extent of the indirect impacts of a storm surge barrier and bay closures are not understood. There is risk that these structures could result in environmental degradation, which can have negative impacts on the recreational and aquaculture industries in the study area. However, storm surge barriers will reduce coastal storm risk in mainland communities such as Somers Point, Linwood, and Northfield during low frequency events when the barrier is closed. Residual risk to infrastructure and properties that don't qualify for elevation could reduce the robustness of coastal communities north of the Absecond Blvd bay closure.		5
G.7	4G5 + Non-structural and Perimeter in Southern Ocean City	\$5,574,000,000	\$303,000,000	1.9	10%	6	Pass	1.8	4	Pass	Unknown	Storm surge barriers will manage risk from low frequency storms in the area of influence around Great Egg Harbor, but will not address the risk to communities from higher frequency events. Non-structural measures to the north of the Absecon Bay Blvd and around Corsons Inlet will reduce risk to structures from nuisance flooding, but will not impact other critical infrastructure such as roads. The floodwall in Southern Ocean City will reduce immundation from higher frequency events.	Storm surge barriers and bay closures will manage risk from low frequency coastal storms, but will not address the risk to communities from higher frequency events. There is risk that elevating structures north of the Absecon Bay Blvd closure and around Corsons Inlet might create a false sense of security during a storm event reducing compliance with evacuation orders. People sheltering in place could increase both their personal risk and the risk to emergency responders.	Exposure of critical infrastructure and evacuation routes is lessened around Great Egg Inlet and south of the Absecon Blvd bay closure during low frequency events when the storm surge barrier is closed. However, infrastructure is vulnerable when the storm surge barriers are open. The construction of the bay closure will elevate Absecon Blvd, which will reduce exposure of the evacuation route to coastal storm risk. The floodwall in Southern Ocean City could improve risk management for critical infrastructure in this area. North of the bay closure and around Corsons Inlet, there is no risk reduction to critical infrastructure or evacuation routes. Modeling would need to be completed to confirm that the bay closure doesn't induce flooding north of the structure from Little Egg Inlet.	As of now, the full extent of the indirect impacts of a storm surge barrier and bay clostures are not understood. There is risk that these structures could result in environmental degradation, which can have negative impacts on the recreational and aquaculture industries in the study area. However, storm surge barriers will reduce coastal storm risk in mainland communities such as Somers Point, Linwood, and Northfield during low frequency events when the barrier is closed. Residual risk to infrastructure and properties that don't qualify for elevation could reduce the robustness of coastal communities north of the Absecond Blvd bay closure and around Corsons Inlet. There is potential for reduction in bayside views and access by floodwalls in Southern Ocean City. Real estate easements required to construct walls could be difficult to obtain.	6	
G.6	4G5 + Non-structural in Southern Ocean City	\$5,521,000,000	\$302,000,000	1.9	11%	7	Pass	1.8	4	Pass	Unknown	from low frequency storms in the area of influence around Great Egg Harbor, but will not address the risk to communities from higher frequency	not address the risk to communities from higher frequency events. There is risk that elevating structures north of the Absecon Bay Blvd closure and around Corsons Inlet might create a false sense of security during a storm event reducing	Exposure of critical infrastructure and evacuation routes is lessened around Great Egg Inlet and south of the Absecon Blvd bay closure during low frequency events when the storm surge barrier is closed. However, infrastructure is vulnerable when the storm surge barriers are open. The construction of the bay closure will elevate Absecon Blvd, which will reduce exposure of the evacuation route to coastal storm risk. North of the bay closure and around Corsons Inlet, there is no risk reduction to critical infrastructure or evacuation routes. Modeling would need to be completed to confirm that the bay closure doesn't induce flooding north of the structure from Little Egg Inlet.	As of now, the full extent of the indirect impacts of a storm surge barrier and bay closures are not understood. There is risk that these structures could result in environmental degradation, which can have negative impacts on the recreational and aquaculture industries in the study area. However, storm surge barriers will reduce coastal storm risk in mainland communities such as Somers Point, Linwood, and Northfield during low frequency events when the barrier is closed. Residual risk to infrastructure and properties that don't qualify for elevation could reduce the rebustness of coastal communities north of the Absecond Blvd bay closure and around Corsons Inlet.	7	

Plan Formulation Appendix – A

21

4G.5	All Closed Less Corson/Little Egg/Absecon + Absecon Blvd + Non-structural in Brigantine and Absecon	\$5,132,000,000	\$301,000,000	2.0	13%	8	Pass	1.8	4	Pass	Unknown	Storm surge barriers will manage risk from low frequency storms in the area of influence around Great Egg Harbor, but will not address the risk to communities from higher frequency events. Non-structural measures to the north of the Absecon Bay Blyd will reduce risk to structures from nuisance flooding, but will not impact other critical infrastructure such as roads. No coastal storm risk management is provided to communities around Corsons Inlet.	risk from low frequency coastal storms, but will not address the risk to communities from higher frequency events. Additionally, communities around Corsons Inlet remain vulnerable as this inlet will not be closed. There is risk that elevating structures north of the Absector Bay Blyd closure	exposure of the evacuation route to coastal storm risk. North of the bay closure and around Corsons Inlet,	As of now, the full extent of the indirect impacts of a storm surge barrier and bay closures are not understood. There is risk that these structures could result in environmental degradation, which can have negative impacts on the recreational and aquaculture industries in the study area. However, storm surge barriers will reduce coastal storm risk in mainland communities such as Somers Point, Linwood, and Northfield during low frequency events when the barrier is closed. Residual risk to infrastructure and properties that don't qualify for elevation could reduce the robustness of coastal communities north of the Absecond Blvd bay closure. No coastal storm risk management on around Corsons Inlet can have negative impacts on these communities.	8	4
4G.12	G9 + South Ocean City Bay Closur	\$6,035,000,000	\$299,000,00	0 1.8	6%		pass	1.8	5	Pass	Unknown	Storm surge barriers will manage risk from low frequency storms in the area of influence around Great Egg Harbor, but will not address the risk to communities from higher frequency events. Non-structural measures to the north of the Absecon Bay Blvd on the mainland will reduce risk to structures from nuisance flooding, but will not impact other critical infrastructure such as roads. The floodwall around Brigantine will reduce innundation from higher frequency events.	Bay Blvd closure might create a false seuse of security during a storm event reducing compliance with evacuation orders. People sheltering in place could increase both their personal risk and the risk to emergency	Exposure of critical infrastructure and evacuation routes is lessened around Great Egg Inlet and south of the Absecon Blvd bay closure during low frequency events when the storm surge barrier is closed. However, infrastructure is vulnerable when the storm surge barriers are open. The construction of the Absecon Blvd bay closure will elevate Absecon Blvd, which will reduce exposure of the evacuation route to coastal storm risk. The floodwall around Brigantine could improve risk management for critical infrastructure in this area. On the mainland north of the Absecon Blvd bay closure there is no risk reduction to critical infrastructure or evacuation routes. Modeling would need to be completed to confirm that the bay closure doesn't induce flooding north of the structure	As of now, the full extent of the indirect impacts of a storm surge barner and bay closures are not understood. There is risk that these structures could result in environmental degradation, which can have negative impacts on the recreational and aquaculture industries in the study area. However, storm surge barriers will reduce coastal storm risk in mainland communities such as Somers Point, Linwood, and Northfield during low frequency events when the barrier is closed. Residual risk to infrastructure and properties that don't qualify for elevation could reduce the robustness of coastal communities on the mainland north of the Absecoud Blvd bay closure. There is potential for reduction in bayside views and access by floodwalls in Brigantine. Real estate easements required to construct walls could be difficult to obtain.		9
4G.11	4G9 + Non-structural and Perimeter in Southern Ocean City	\$6,059,000,000	\$299,000,000	1.8	6%	10	Pass	2.0	4	Pass	Unknown	Storm surge barriers will manage risk from low frequency storms in the area of influence around Great Egg Harbor, but will not address the risk to communities from higher frequency events. Non-structural measures to the north of the Absecon Bay Blvd on the mainland and around Corsons halet to the south will reduce risk to structures from misance flooding, but will not impact other critical infrastructure such as roads. The floodwalls around Brigantine and southern Ocean City will reduce immundation from higher frequency events.	personal risk and the risk to emergency	Exposure of critical infrastructure and evacuation routes is lessened around Great Egg Inlet and south of the Absecon Blvd bay closure during low frequency events when the storm surge barrier is closed. However, infrastructure is vulnerable when the storm surge barriers are open. The construction of the bay closure will elevate Absecon Blvd, which will reduce exposure of the evacuation route to coastal storm risk. The floodwalls around Brigantine and southern Ocean City could improve risk management for critical infrastructure in this area. On the mainland north of the Absecon Blvd bay closure and around Corsous Inlet, there is no risk reduction to critical infrastructure or evacuation routes. Modeling would need to be completed to confirm that the bay closure doesn't induce flooding north of the structure from Little Egg Inlet.	As of now, the full extent of the indirect impacts of a storm surge barrier and bay closures are not understood. There is risk that these structures could result in environmental degradation, which can have negative impacts on the recreational and aquaculture industries in the study area. However, storm surge barriers will reduce coastal storm risk in mainland communities such as Somers Point, Linwood, and Northfield during low frequency events when the barrier is closed. Residual risk to infrastructure and properties that don't qualify for elevation could reduce the robustness of coastal communities on the mainland north of the Absecond Blvd bay closure and to the south around Corsons Inlet. There is potential for reduction in bayside views and access by floodwalls in Brigantine and southern Ocean City. Real estate easements required to construct walls could be difficult to obtain.	10	4
4G.10	4G9 + Non-structural in Southern Ocean City	\$6,006,000,000	\$297,000,000	1.8	7%	11	Pass	1.8	4	Pass	Unknown	Storm surge barriers will manage risk from low frequency storms in the area of influence around Great Egg Harbor, but will not address the risk to communities from higher frequency events. Non-structural measures to the north of the Absecon Bay Blvd on the mainland and around Corsons Inlet to the south will reduce risk to structures from muisance flooding, but will not impact other critical infrastructure such as roads. The floodwall around Brigantine will reduce innundation from higher frequency events.	risk from low frequency coastal storms, but will not address the risk to communities from higher frequency events. There is risk that elevating structures on the mainland north of the Absecon Bay Blvd closure and to the south around Corsons Inlet might create a false sense of security during a storm event reducing compliance with evacuation orders. People sheltering in place could increase both their personal risk and the risk to emergency	events when the storm surge barrier is closed. However, infrastructure is vulnerable when the storm surge barriers are open. The construction of the bay closure will elevate Absecon Blvd, which will reduce exposure of the evacuation route to coastal storm risk. The floodwall around Brigantine could improve risk management for critical infrastructure in this area. On the mainland north of the Absecon Blvd bay closure and around Corsons lalet there is no risk reduction to	As of now, the full extent of the indirect impacts of a storm surge barrier and bay closuses are not understood. There is risk that these structures could result in environmental degradation, which can have negative impacts on the recreational and aquaculture industries in the study area. However, storm surge barriers will reduce coastal storm risk in mainland communities such as Somers Point, Linwood, and Northfield during low frequency eventres when the barrier is closed. Residual risk to infrastructure and properties that don't qualify for elevation could reduce the robustness of coastal communities on the mainland north of the Absecond Blvd bay closure and to the south around Corsons Inlet. There is potential for reduction in bayside views and access by floodwalls in Brigantine. Real estate easements required to construct walls could be difficult to obtain.	11	4
4G.9	All Closed Less Corson/Little Egg/Absecon + Absecon Blvd + Brigantine Perimeter+ Non- structural in Absecon	\$5,617,000,000	\$296,000,000	1.9	10%	12	Pass	1.8	4	Pass	Unknown	Storm surge barriers will manage risk from low frequency storms in the area of influence around Great Egg Harbor, but will not address the risk to communities from higher frequency events. Non-structural measures to the north of the Absecon Bay Blvd on the mainland will reduce risk to structures from nuisance flooding, but will not impact other critical infrastructure such as roads. The floodwall around Brigantine will reduce innundation from higher frequency events. No coastal storm risk management is provided to communities around Corsons Inlet.	risk from low frequency coastal storms, but will not address the risk to communities from higher frequency events. Additionally, communities around Corsons Inlet remain vulnerable as this inlet will not be closed. There is risk that elevating structures on the mainland north of the Absecon Bay Blvd closure might create a false sense of security during a storm event reducing compliance with evacuation orders. People		As of now, the full extent of the indirect impacts of a storm surge barrier and bay closures are not understood. There is risk that these structures could result in environmental degradation, which can have negative impacts on the recreational and aquaculture industries in the study area. However, storm surge barriers will reduce coastal storm risk in mainland communities such as Somers Point, Linwood, and Northfield during low frequency events when the barrier is closed. Residual risk to infrastructure and properties that don't qualify for elevation could reduce the robustness of coastal communities on the mainland north of the Absecond Blvd bay closure. There is potential for reduction in bayside views and access by floodwalls in Brigantine. Real estate easements required to construct walls could be difficult to obtain.No coastal storm risk management on around Corsons Inlet can have negative impacts on these communities.	12	4

Plan Formulation Appendix – A

4G.3	4G1 + Perimeter and non- structural in Southern Ocean City	\$5,326,000,000	\$296,000,000	1.9	12%	13	Pass	1.8	4	Pass	Unknown	Storm surge barriers will manage risk from low frequency storms in the area of influence around Great Egg Harbor, but will not address the risk to communities from higher frequency events. The floodwall in Southern Ocean City will reduce immundation from higher frequency events. Nonstructural measures on the mainland around Corsons Inlet will reduce risk to structures from nuisance flooding, but will not impact other critical infrastructure such as roads. No coastal storm risk management is provided to communities north of the Absecon Blvd bay closure.	around Corsons inlet might create a false sense of security during a storm event reducing compliance with evacuation orders. People sheltering in place could increase both their	routes is lessened around Great Egg Inlet and south of the Absecon Blvd bay closure during low frequency events when the storm surge barrier is closed. However, infrastructure is vulnerable when the storm surge barriers are open. The construction of the bay closure will elevate Absecon Blvd, which will reduce exposure of the evacuation route to coastal storm risk. The floodwall in Southern Ocean City could improve risk management for critical infrastructure in this area.	As of now, the full extent of the indirect impacts of a storm surge barrier and bay closures are not understood. There is risk that these structures could result in environmental degradation, which can have negative impacts on the recreational and aquaculture industries in the study area. However, storm surge barriers will reduce coastal storm risk in mainland communities such as Somers Point, Linwood, and Northfield during low frequency events when the barrier is closed. No coastal storm risk management on north of the Absecon Bay Blvd closure can have negative impacts on these communities. Residual risk to infrastructure and properties that don't qualify for elevation could reduce the robustness of coastal communities on the mainland around Corsons Inlet. Additionally, there might be community opposition to selective elevating of structures and the needed real estate easements. There is potential for reduction in bayside views and access by floodwalls in Southern Ocean City. Real estate easements required to construct walls could be difficult to obtain.	13	4
4G.2	4G1 + Non-structural in Southern Ocean City	\$5,273,000,000	\$294,000,000	1.9	13%	14	Pass	1.8	4	Pass	Unknown	Storm surge barriers will manage risk from low frequency storms in the area of influence around Great Egg Harbor, but will not address the risk to communities from higher frequency events. Non-structural measures around Corsons Inlet will reduce risk to structures from muisance flooding, but will not impact other critical infrastructure such as roads. No coastal storm risk management is provided to communities north of the Absecon Blvd bay closure.	coastal storm damages from Little Egg Iulet to the north. There is risk that evelating structures around Corsons inlet might create a false sense of security during a storm event reducing compliance with evacuation orders. People	Exposure of critical intrastructure and evacuation routes is lessened around Great Egg Inlet and south of the Absecon Blvd bay closure during low frequency events when the storm surge barrier is closed. However, infrastructure is vulnerable when the storm surge barriers are open. The construction of the bay closure will elevate Absecon Blvd, which will reduce exposure of the evacuation route to coastal storm risk. North of the bay closure and around Corsons Inlet	As of now, the full extent of the indirect impacts of a storm surge barrier and bay closures are not understood. There is risk that these structures could result in environmental degradation, which can have negative impacts on the recreational and aquaculture industries in the study area. However, storm surge barriers will reduce coastal storm risk in mainland communities such as Somers Point, Linwood, and Northfield during low frequency events when the barrier is closed. No coastal storm risk management on north of the Absecon Bay Blvd closure can have negative impacts on these communities. Residual risk to infrastructure and properties that don't qualify for elevation could reduce the robustness of coastal communities around Corsons Inlet. Additionally, there might be community opposition to selective elevating of structures and the needed real estate easements.	14	4
4G.1	All Closed Less Corson/Little Egg/Absecon + Absecon Blvd	\$4,884,000,000	\$293,000,000	2.0	15%	15	Pass	1.8	4	Pass	Unknown	from low frequency storms in the area of influence around Great Egg Harbor, but will not address the risk to	Storm surge barriers and bay closures will manage risk from low frequency coastal storms, but will not address the risk to communities from higher frequency events. Additionally, communities around Corsons Inlet remain vulnerable as this inlet will not be closed. Communities north of the Absecon Blvd Bay closure will be vulnerable to coastal storm damages from Little Egg Inlet to the north.	there is no risk raduction to critical infrastructure or	As of now, the full extent of the indirect impacts of a storm surge barrier and bay closures are not understood. There is risk that these structures could result in environmental degradation, which can have negative impacts on the recreational and aquaculture industries in the study area. However, storm surge barriers will reduce coastal storm risk in mainland communities such as Somers Point, Linwood, and Northfield during low frequency events when the barrier is closed. No coastal storm risk management on the mainland adjacent to Corsons Inlet and north of the Absecon Bay Blvd closure can have negative impacts on these communities.	15	4
4G.4	4G1+ South Ocean City Bay Closure	\$4,884,000,000	\$293,000,000	2.0	15%	16	Pass	1.8	5	Pass	Unknown	risk to communities from higher		However, infrastructure is vulnerable when the storm surge barriers are open. The construction of the bay closure will elevate Absecon Blvd, which will reduce exposure of the evacuation route to coastal storm risk. North of the Absecon Blvd bay closure, there is no risk	As of now, the full extent of the indirect impacts of a storm surge barrier and bay closures are not understood. There is risk that these structures could result in environmental degradation, which can have negative impacts on the recreational and aquaculture industries in the study area. However, storm surge barriers will reduce coastal storm risk in mainland communities such as Somers Point, Linwood, and Northfield during low frequency events when the barrier is closed. No coastal storm risk management north of the Absecon Bay Blvd closure can have negative impacts on these communities.	16	5
4E.2	4E1+ Non-Structural	\$7,141,000,000	\$160,000,000	1.4	17%	17	Pass	1.8	3	Pass	Unknown	Storm surge barriers will manage risk from low frequency storms in the area of influence around Great Egg Harbor and Absecon Inlets, but will not address the risk to communities from higher frequency events.	Storm surge barriers will manage risk from low frequency coastal storms, but will not address the risk to communities from higher frequency events. Additionally, communities on the mainland Little Egg Inlet remain vulnerable as these inlets will not be closed. There is risk that evelating structures might create a false sense of security during a storm event reducing compliance with evacuation orders in mainland communities adjacent to Little Egg Inlet.	Exposure of critical infrastructure and evacuation routes is lessened around Great Egg Harbor and Absecon Inlets during low frequency events when the storm sures barrier is closed Howards infrastructure in	As of now, the full extent of the indirect impacts of a storm surge barrier are not understood. There is risk that these structures could result in environmental degradation, which can have negative impacts on the recreational and aquaculture industries in the study area. Residual risk to infrastructure and properties that don't qualify for elevation could reduce the robustness of coastal communities in Southern Ocean City and Absecon. Additionally, there might be community opposition to selective elevating of structures and the needed real estate easements.	17	3

Plan Formulation Appendix – A

23

4E.4	4E1 + Southern Ocean City Bay Closure + Non-structural	\$7,174,000,000	\$146,000,000	1.3	15%	18	Pass	1.8	4	Pass		Storm surge barriers will manage risk from low frequency storms in the area of influence around Great Egg Harbor and Absecon Inlets, but will not address the risk to communities from higher frequency events. The floodwall in Southern Ocean City will reduce innundation from higher frequency events.	Storm surge barriers will manage risk from low frequency coastal storms, but will not address the risk to communities from higher frequency events. Additionally, communities on the mainland around Corsons Inlet and Little Egg Inlet remain vulnerable as these inlets will not be closed. There is risk that evelating structures might create a false sense of security during a storm event reducing compliance with evacuation orders in mainland communities adjacent to Little Egg Inlet and Corsons Inlet. People sheltering in place could increase both their personal risk and the risk to emergency responders.	during low frequency events when the storm surge barrier is closed. However, infrastructure is vulnerable when the storm surge barriers are open. The floodwall in Southern Ocean City could improve risk	As of now, the full extent of the indirect impacts of a storm surge barrier and bay closures are not understood. There is risk that these structures could result in environmental degradation, which can have negative impacts on the recreational and aquaculture industries in the study area. However, storm surge barriers will reduce coastal storm risk in mainland communities during low frequency events when the barrier is closed. Residual risk to infrastructure and properties that don't qualify for elevation could reduce the robustness of coastal communities on the mainland adjacent to Little Egg Inlet. Additionally, there might be community opposition to selective elevating of structures and the needed real estate easements.	18	4
4E.3	4E2 + Southern Ocean City Perimeter	\$7,194,000,000	\$146,000,000	1.3	16%	19	Pass	1.8	3	Pass	Unknown	Storm surge barriers will manage risk from low frequency storms in the area of influence around Great Egg Harbor and Absecon Inlets, but will not address the risk to communities from higher frequency events. The floodwall in Southern Ocean City will reduce innundation from higher frequency events.	Storm surge barriers will manage risk from low frequency coastal storms, but will not address the risk to communities from higher frequency events. Additionally, communities on the mainland around Corsons Inlet and Little Egg Inlet remain vulnerable as these inlets will not be closed. There is risk that evelating structures might create a false sense of security during a storm event reducing compliance with evacuation orders in mainland communities adjacent to Little Egg Inlet and Corsons Inlet. People sheltering in place could increase both their personal risk and the risk to emergency responders.	Exposure of critical infrastructure and evacuation routes is lessened around Manasquan and Barnegat Inlets during low frequency events when the storm surge barrier is closed. However, infrastructure is vulnerable when the storm surge barriers are open. The floodwall in Southern Ocean City could improve risk management for critical infrastructure in this area.	As of now, the full extent of the indirect impacts of a storm surge barrier are not understood. There is risk that these structures could result in environmental degradation, which can have negative impacts on the recreational and aquaculture industries in the study area. However, storm surge barriers will reduce coastal storm risk in mainland communities during low frequency events when the barrier is closed. Residual risk to infrastructure and properties that don't qualify for elevation could reduce the robustness of coastal communities on the mainland adjacent to Corsons and Little Egg Inlet. Additionally, there might be community opposition to selective elevating of structures and the needed real estate easements. Potential for reduction in bayside views and access by floodwalls in Southern Ocean City. Real estate easements required to construct walls could be difficult to obtain.	19	3
4E.1	All Closed Less Corson/Little Egg	\$6,734,000,000	\$145,000,000	1.3	19%	20	Pass	1.8	3	Pass	Unknown	Storm surge barriers will manage risk from low frequency storms in the area of influence around Great Egg Harbor and Absecon Inlets, but will not address the risk to communities from higher frequency events.	Storm surge barriers will manage risk from low frequency coastal storms, but will not address the risk to communities from higher frequency events. Additionally, southern Ocean City and communities on the mainland around Corsons Inlet and Little Egg Inlet remain vulnerable as these inlets will not be closed.	Exposure of critical infrastructure and evacuation routes is lessened around Manasquan and Barnegat Inlets during low frequency events when the storm surge barrier is closed. However, infrastructure is vulnerable when the storm surge barriers are open.	As of now, the full extent of the indirect impacts of a storm surge barrier are not understood. There is risk that these structures could result in environmental degradation, which can have negative impacts on the recreational and aquaculture industries in the study area.	20	3
4A	All Non-Structural	\$1,955,000,000	\$77,000,000	2.1	79%	21	Pass	4.2	1	Pass		No reduction in innudation during higher frequency events	There is risk that evelating structures might create a false sense of security during a storm event reducing compliance with evacuation orders. People sheltering in place could increase both their personal risk and the risk to emergency	evacuation routes	Residual risk to infrastructure and properties that don't qualify for elevation could reduce the robustness of coastal communities. Additionally, there might be community opposition to selective elevating of structures and the needed real estate easements.	21	1
															As of now, the full extent of the indirect impacts of a storm surge		
4F.3	4F2+ Perimeter in Southern Ocean City	\$10,274,000,000	\$34,000,000	1.1	4%	22	Pass	1.8	4	Fail	Unknown	Storm surge barriers will manage risk from low frequency storms in the area of influence around Great Egg Harbor and Absecon Inlets, but will not address the risk to communities from higher frequency events. The floodwall in Southern Ocean City will reduce innundation from higher frequency events.	Storm surge barriers will manage risk from low frequency coastal storms, but will not address the risk to communities from higher frequency events. Additionally, communities on the mainland around Corsons Inlet remain vulnerable as these inlets will not be closed. There is a risk that elevating structures adjacent to Corsons Inlet might create a false sense of security during a storm event reducing compliance with evacuation orders. People sheltering in place could increase both their personal risk and the risk to emergency responders.	Exposure of critical infrastructure and evacuation routes is lessened around Great Egg and Absecon Inlets during low frequency events when the storm surge barrier is closed. However, infrastructure is vulnerable when the storm surge barriers are open. The floodwall in Southern Ocean City could improve risk management for critical infrastructure in this area.	barrier and bay closures are not understood. There is risk that these structures could result in environmental degradation, which can have negative impacts on the recreational and aquaculture industries in the study area. However, storm surge barriers will reduce coastal storm risk in mainland communities during low frequency events when the barrier is closed. No coastal storm risk management on the mainland adjacent to Corsons Inlet can have negative impacts on these communities. Residual risk to infrastructure and properties that don't qualify for elevation could reduce the robustness of coastal communities adjacent to Corsons Inlet. Additionally, there might be community opposition to selective elevating of structures and the needed real estate easements. Potential for reduction in bayside views and access by floodwalls in Southern Ocean City. Real estate easements required to construct walls could be difficult to obtain.	N/A	4

4F.4	4F1+ South Ocean City Bay Closure	\$9,831,000,000	\$30,000,000	1.0	7%	24	Pass	1.7	5	Fail	Unknown	Storm surge barriers and bay closures will manage risk from low frequency storms in the area of influence around Great Egg Harbor and Absecon Inlets, but will not address the risk to communities from higher frequency events.	Storm surge barriers will manage risk from low frequency coastal storms, but will not address the risk to communities from higher frequency events.	Exposure of critical infrastructure and evacuation routes is lessened around Great Egg and Absecon Inlets during low frequency events when the storm surge barrier is closed. However, infrastructure is vulnerable when the storm surge barriers are open.	As of now, the full extent of the indirect impacts of a storm surge barrier and bay closures are not understood. There is risk that these structures could result in environmental degradation, which can have negative impacts on the recreational and aquaculture industries in the study area. However, storm surge barriers will reduce coastal storm risk in mainland communities during low frequency events when the barrier is closed.	N/A	5
4F,1	All Closed Less Corson/Little Egg + North Point Bay Closure	\$9,831,000,000	\$30,000,000	1.0	7%	25	Pass	1.8	4	Fail	Unknown	Storm surge barriers will manage risk from low frequency storms in the area of influence around Great Egg Harbor and Absecon Inlets, but will not address the risk to communities from higher frequency events.	Storm surge barriers will manage risk from low frequency coastal storms, but will not address the risk to communities from higher frequency events. Additionally, communities on the mainland around Corsons Inlet remain vulnerable as these inlets will not be closed.	Exposure of critical infrastructure and evacuation routes is lessened around Great Egg and Absecon Inlets during low frequency events when the storm surge barrier is closed. However, infrastructure is vulnerable when the storm surge barriers are open.	As of now, the full extent of the indirect impacts of a storm surge barrier and bay closures are not understood. There is risk that these structures could result in environmental degradation, which can have negative impacts on the recreational and aquaculture industries in the study area. However, storm surge barriers will reduce coastal storm risk in maniland commutuities during low frequency events when the barrier is closed. No coastal storm risk management on the mainland adjacent to Corsons Inlet can have negative impacts on these communities.	N/A	4
South	Region (Strathmere to Cape May)					Ш											
	All Perimeter Less Seven Miles/Strathmere non-structural	\$2,287,000,000	\$96,000,000	1,9	34%	1	Pass	3.3	2	Pass	Unknown	No reduction in immulation during higher frequency events in Strathmere and 7 Mile Island. Floodwalls and Levees would reduce innundation during higher frequency events in Cape May, the Wildwoods, and Sea Isle City.	There is risk that evelating structures might creat a false sense of security during a storm event reducing compliance with evacuation orders. People sheltering in place could increase both their personal risk and the risk to emergency responders.	Exposure of critical infrastructure and evacuation routes is lessened in the Wildwoods, Cape May, and Sea Isle City, Exposure to critical infrastructure is not lessened in Strathmere and 7 Mile Island. Infrastructure and evacuation routes remain vunerable on the mainland.		1	2
5C	All Perimeter Less Seven Mile	\$1,863,000,000	\$87,000,000	1.9	42%	2	Pass	3.3	2	Pass	Unknown	No reduction in innudation during higher frequency events in Strathmere and 7 Mile Island. Floodwalls and Levees would reduce innundation during higher frequency events in Cape May, the Wildwoods, and Sea Isle City.	No coastal storm risk management is provided to vulnerable communites in Strathmere and 7 Mile Island.	lessened in Strathmere and 7 Mile Island.	Along the floodwalls in Sea Isle City, the Wildwoods, and Cape May, there is potential for reduction in bayside views and access by floodwalls. There will also likely be difficulties in obtaining real estate easements required to construct walls. Communities in Strathmere and 7 Mile Island may be more significantly impacted during future coastal storm events due to no project in these areas.	2	2
	All Perimeter Less Seven Mile + Non-structural	\$3,429,000,000	\$57,000,000	1.3	24%	3	Pass	3.3	2	Pass	Unknown			Exposure of critical infrastructure and evacuation routes is lessened in the Wildwoods, Cape May, 7 Mile Island and Sea Isle City, Exposure to critical infrastructure is not lessened in Strathmere. Infrastructure and evacuation routes remain vunerable on the mainland.	Residual risk to infrastructure and properties that don't qualify for elevation in Strathmere could reduce the robustness of those coastal communities. Additionally, there might be community opposition to selective elevating of structures and the needed real estate easements. Along the floodwalls in Sea Isle City, the Wildwoods, 7 Mile Island, and Cape May, there is potential for reduction in bayside views and access by floodwalls. There will also likely be difficulties in obtaining real estate easements required to construct walls.	3	2
		\$3,424,000,000	\$51,000,000	1.3	25%	4	Pass	3.3	2	Pass	Unknown	Floodwalls and Levees would reduce innundation during higher frequency events	No coastal storm risk management is provided to vulnerable communities on the mainland	Exposure of critical infrastructure and evacuation routes is lessened on the barrier islands. Infrastructure and evacuation routes remain vunerable on the mainland.	Potential for reduction in bayside views and access by floodwalls. Real estate easements required to construct walls.	4	2
	All Non-Structural	\$1,467,000,000	\$44,000,000	1.8	68%	5	Pass	4.2	1	Pass	Unknown	No reduction in innudation during higher frequency events	There is risk that evelating structures might create a false sense of security during a storm event reducing compliance with evacuation orders. People sheltering in place could increase both their personal risk and the risk to emergency	No reduction of exposure of critical infrastructure and evacuation routes	Residual risk to infrastructure and properties that don't qualify for elevation could reduce the robustness of coastal communities. Additionally, there might be community opposition to selective elevating of structures and the needed real estate easements.	5	1

5E.2	5E+ (1) No Action, OR (2) Non- Structural	\$4,681,000,000	\$17,000,000	1.1	6%	6	Pass	2.0	3	Fail	Unknown	Storm surge barriers will manage risk from low frequency storms in the area of influence aroundCape May Canal, Hereford and Townsends inlets, but wil not address the risk to communities from higher frequency events.	Storm surge barriers will manage risk from low frequency coastal storms, but will not address the risk to communities from higher frequency events. There is risk that elevating structures might create a false sense of security during a storm event reducing compliance with evacuation orders around Srathmere. People sheltering in place could increase both their personal risk and the risk to emergency responders.	Exposure of critical infrastructure and evacuation routes is lessened around Cape May Canal, Hereford and Townsends inlets during low frequency events when the storm surge barrier is closed. However, infrastructure is vulnerable in Strathmere where non-structural measures will be implemented.	As of now, the full extent of the indirect impacts of a storm surge barrier are not understood. There is risk that these structures could result in environmental degradation, which can have negative impacts on the recreational and aquaculture industries in the study area. However, storm surge barriers will reduce coastal storm risk in mainland communities during low frequency events when the barrier is closed. Residual risk to infrastructure and properties that don't qualify for elevation could reduce the robustness of coastal communities in Strathmere. Additionally, there might be community opposition to selective elevating of structures and the needed real estate easements.	N/A	3
5E.1	All Closed less Corson	\$4,639,000,000	\$16,000,000	1.1	6%	7	Pass	2.0	3	Fail	Unknown	Storm surge barriers will manage risk from low frequency storms in the area of influence around Cape May Canal, Hereford and Townsends inlets, but wil not address the risk to communities from higher frequency events.	risk to communities from higher frequency	Exposure of critical infrastructure and evacuation routes is lessened around Cape May Canal, Hereford and Townsends inlets during low frequency events when the storm surge barrier is closed. However, infrastructure is vulnerable in Strathmere near Corson's Inlet	As of now, the full extent of the indirect impacts of a storm surge barrier are not understood. There is risk that these structures could result in environmental degradation, which can have negative impacts on the recreational and aquaculture industries in the study area. However, storm surge barriers will reduce coastal storm risk in mainland communities during low frequency events when the barrier is closed. The outmission of coastal storm risk management in Strathmere near Corson's Inlet could have a negative impact on this community in the future	N/A	3
5F	All Closed Less Corson Sea isle Closure	\$5,266,000,000	-\$11,000,000	1.0	4%	8	Fail	2.0	3	Fail	Unknown	Storm surge barriers will manage risk from low frequency storms in the area of influence around Cape May Canal, Hereford and Townsends inlets, but will not address the risk to communities from higher frequency events.		Exposure of critical infrastructure and evacuation routes is lessened around Cape May Canal, Hereford and Townsends inlets during low frequency events when the storm surge barrier is closed. The Bay closure at Sea Isle City Blvd will reduce risk to that evacuation route. However, urfrastructure is vulnerable in Strathmere where non-structural measures will be implemented.	As of now, the full extent of the indirect impacts of a storm surge barrier and bay closure are not understood. There is risk that these structures could result in environmental degradation, which can have negative impacts on the recreational and aquaculture industries in the study area. However, storm surge barriers will reduce coastal storm risk in mainland communities during low frequency events when the barrier is closed. Residual risk to infrastructure and properties that don't qualify for elevation could reduce the robustness of coastal communities in Strathmere. Additionally, there might be community opposition to selective elevating of structures and the needed real estate easements.		3
5G	All Closed Less Corson+Sea Isle+Wildwood+Stone Harbor	\$5,924,000,000	-\$50,000,000	0.9	5%	9	Fail	2.0	3	Pass	Unknown	Storm surge barriers will manage risk from low frequency storms in the area of influence around Cape May Canal and Townsends inlets, but will not address the risk to communities from higher frequency events.	Storm surge barriers will manage risk from low frequency coastal storms, but will not address the risk to communities from higher frequency events. There is risk that elevating structures might create a false sense of security during a storm event reducing compliance with evacuation orders around Strathmere. People sheltering in place could increase both their personal risk and the risk to emergency responders. Additionally, more modeling would need to occur to verify that the bay closures will not induce flooding in Strathmere	Exposure of critical infrastructure and evacuation routes is lessened around Cape May Canal, Hereford and Townsends inlets during low frequency events when the storm surge barrier is closed. The Bay closures at Sea Isle City Blvd, Stone Harbor Blvd, and Wildwood Blvd will reduce risk to that evacuation route. However, infrastructure is vulnerable in Strathmere where non-structural measures will be implemented.	As of now, the full extent of the indirect impacts of a storm surge barrier and bay closure are not understood. There is risk that these structures could result in environmental degradation, which can have negative impacts on the recreational and aquaculture industries in the study area. However, storm surge barriers will reduce coastal storm risk in mainland communities during low frequency events when the barrier is closed. Residual risk to infrastructure and properties that don't qualify for elevation could reduce the robustness of coastal communities in Strathmere. Additionally, there might be community opposition to selective elevating of structures and the needed real estate easements.		3

A-5) FOCUSED ARRAY COMPARISON MATRIX

This section includes a comparison of the 16 alternative plans plus six permutations included in the focused array (Table 7). This table shows the detailed results associated with the screening of the 51 alternative plans discussed in Chapter 10. Plan Formulation Process of the Main Report. Results included in this table include the NED, OSE and EQ systems of accounts as well as the Planning Criteria identified in ER 1105-2-100. The focused array of alternatives are presented in this table by the Shark River, North, Central and South regions of the study area.

			Planning Criteria										Syste	em of Accounts		
NJBB TSP IPR Focused Array					Nati	onal Economic Dev	elopment (I	NED)	1	Em	riomment	al Quality			Ether Social Effects/USE1	
Comparison	Effectiveness	Efficiency	Acceptability	Completeness	Initial Construction	Average Annual Net Benefits	BCR	Residual Damages	NED Rank	EQ Index Score	EQ Rank	Direct Impac Acres (all habitats)	(Soisson) Floriding (Smith hade and Vinterestrates	infrastrustus Exposus	Community Colorsion
Shark River	<u>.</u>		*													
2A All Non-Structural	Pass - elevating structures will reduce damages to buildings, but do not reduce risk to other infrastructure	Pass (BCR>1)	Pass: There is risk due to uncertainty of implementathility due to remaining questions about compliance with state and local laws.	Pass - Very high residual risk (71%)	\$23,000,000	\$286,000	1.3	88%	1	4.2	à	negligible	No reduction in innudation during higher frequency events	There is risk that devating structures might create a false sense of security during a storm event reducing compliance with evacuation orders. People sheltering in place could increase both their personal risk and the risk to emergency responders.		Residual risk to infrastructure and properties that don't qualify for delevation could reduce the robustness of coastal communities. Additionally, there might be community opposition to selective elevating of structures and the needed real estate easements.
North Region (Manasquan to Little Egg I	nlet)	L.	+		L	+ 	1		.L	4			1 <u>D</u>			
3E.2 All Cosed Less Little Egg + Non- Structural	Pass - Storm surge barriers will reduce coastal storm risk during low if equency events, but will not reduce risk from more frequent storm events. Elevating structures will reduce damages to buildings, but do not reduce risk to other infrastructure	Pass (BCR>1)	Pass: There is risk that the project may not be implementable due to environmental laws. This risk is based in the very high uncertainty of indirect impacts to water quality and circulation from Storm Surge Barriers. There is risk due to uncertainty of implementability due to remaining questions about compliance with state and local laws.	Pass: Provides CSRM benefits to both barrier islands and mainland communities, but only during low frequency events. Structure elevation will provide some CSRM to more vulnerable structures.	\$3,838,000,000	\$160,000,000	1.8	34%	ĭ	1.8	3	31.6	Storm surge barriers will manage risk from low frequency storms in the area of influence around Manasquan and Barnegar inlies, but will not address the risk to communities from higher frequency equats	Storm surge barriers will manage risk from low frequency coastal storms, but will not address the risk to communities from higher frequency events. There is risk that elevating structures might reate a false sense of security during a storm event reducing compliance with evacuation orders around Tuckerton. People sheltering in place could increase both their personal risk and the risk to emergency responders.	Exposure of critical infrastructure and evacuation routes is lessened around Manasquan and Barnegat-Inlets during low frequency events when the storm surge barrier is closed However, infrastructure is vulnerable in the southern vincinity of Tuckerton where non-structural measures will be implemented.	As of now, the full extent of the indirect impacts of a storm surge barrier are not understood. There is rick that these structures could result in environmental degradation, which can have negative impacts on the recreational and aquaculture industries in the study area. However, storm surge barriers will reduce cosstal storm risk in mainland communities during low frequency events when the barriers closed. Residual risk to infrastructure and properties that don't qualify for elevation could reduce the robustness of cosstal communities. Additionally, there might be community opposition to selective elevating of structures and the needed real estate easement.
3E.1 All Closed Less Little Egg	Pass - Storm surge harriers will reduce coastal storm risk during low frequency events, but will not reduce risk from more frequent storm events.	Pass (BCR>2)	Pass: There is risk that the project may not be implementable due to environmental laws. This risk is based in the very high uncertainty of indirect impacts to water quality and circulation from Storm Surge Barriers.	communities, but only during low	\$2,549,000,000	\$154,000,000	2.0	44%	2	1.8	3	31.6	Storm surge barriers will manage risk from low frequency storms in the area of influence around Massequen and Barnegat inlets, but will not address the risk to communities from higher frequency events.	Storm surge barriers will manage risk from low frequency coastal storms, but will not address the risk to communities from higher frequency vents. No coastal storm risk management is implemented in the vicinity of Tuckerton.	Exposure of critical in frastructure and evacuation routes is lessened around Manasquan and Barnegat Inlets during low frequency events when the storm surge barrier is dosed However, infrastructure is vulnerable in the southern vincinity of Tuckerton	As of now, the full extent of the indirect impacts of a storm surge barrier are not understood. There is risk that these structures could result in environmental degradation, which can have negative impacts on the recreational and aquaculture industries in the study area. However, storm surge barriers will reduce coastal storm risk in mainland communities during low frequency events when the barrier is closed. The ommission of coastal storm risk management in the vicinity of Truckerson could have a negative impact on this community in the future
3E.3 All Closed Less Little Egg + Non- Structural + LBI Perimeter	High - Storm surge barriers will reduce coastal storm risk during low frequency events, but will not reduce risk from more frequent storm events. Elevating structures will reduce damages to Duldings, but do not reduce risk to other infrastructure on the mainland. In southern LBI, the floodwall will manage risk for both high and low frequency events	Pass (BCR>1)	Pass: There is risk that the project may not be implementable due to environmental laws. This risk is based in the very high uncertainty of indirect impacts to water quality and circulation from Storm Surge Barriers and high uncertainty whether the high direct impacts of a floodwall would be a ceptable to resource agencies. There is also risk due to uncertainty of implementing non-structural measures due to remaining questions about compliance with state and local laws.	Pass: Lowest residual risk plan in this region, Provides CSRM to both mainland and barrier islands.	\$4,776,000,000	\$136,000,000	15	27%	3	1.8	4	165.3	Storm surge barriers will manage risk from low frequency storms in the area of influence around Manasquan and Barriega' mids, but will not address the risk to communities from higher frequency sents. Southern Elb will experience less musiance flooding due to the construction of a floodwall.	Storm surge barriers will manage risk from low frequency coastal storms, but will not address the risk to communities from higher frequency events, except in southern LBI where a floodwall will be ponstructed. There is risk that devaking structures might create a false sense of security during a storm event reducing compliance with evacuation orders around Tucketon. People sheltering in place could increase both their personal risk and the risk to emergency responders.	Exposure of critical infrastructure and evacuation routes is lessened around Manasquan and Barnegat Inlets during low frequency events when the storm surge barner is closed and in LBI due to the presense of a floodwall. However, infrastructure is vulnerable in the southern vincinity of Tuckerton where non-structural measures will be implemented.	
3A All Non-Structural	Pass - elevating structures will reduce damages to buildings, but do not reduce risk to other infrastructure	Pass (BCR>1)	Pass: There is risk due to uncertainty of implementatbility of non-structural measures due to remaining questions about compliance with state and local laws.	Pass - High residual risk (71%). Provides CRSM to both mainland and barrier islands	\$3,629,000,000	\$69,000,000	1.5	63%	4	4.2	1	negligible	No reduction in innudation during higher frequency events	There is risk that evelating structures might create a false sense of security during a storm event reducing compliance with evacuation orders. People sheltering in place could increase both their personal risk and the risk to	No reduction of exposure of critical infrastructure and evacuation routes	Residual risk to infrastructure and properties that don't qualify for a levation could reduce the robustness of coastal communities. Additionally, there might be community opposition to selective elevating of structures and the needed real estate easements.
3D All Perimiter Less Island Beach + Non - Structural	Pass - Elevating structures will reduce damages to buildings, but do not reduce risk to other infrastructure on the mainland. Behind the Manasquan North floodwall, the floodwall will manage risk for both high and low frequency events	Pass (BCR>1)	Pass: There is risk that the project may not be implementable due to environmental laws. This risk is based in the very high uncertainty whether the high direct impacts of a floodwall would be acceptabile to resource a gencies. There is also risk due to uncertainty of implementing non-structural measures due to remaining questions about compliance with state and local laws.	Pace - High residual rick (61%)	23,299,000,000	\$65,000,000	1.4	61%	5	2.9	2	37.2	No reduction in innudation during higher frequency events, except along the Manasquan North floodwall.	There is risk that evelating structures might create a false sense of security during a storm event reducing compliance with evacuation orders. People sheltering in place could increase both their personal risk and the risk to emergency responders.	No reduction of exposure of critical infrastructure an evacuation routes, except along the Manasquan North Floodwall.	
Central Region (Brigantine to Corsons In	let)	ř.	4			1	<u>+</u>	1	+	il.				I.		
All Perimiter Less Brigantine non- Structural	Pass - Elevating structures will reduce damages to buildings, but do not reduce risk to other infrastructure on the mainland. In Ocean City and Absecon Island, the floodwalls will manage risk for both high and low frequency events.	Pass (BCR>2)	Pass: There is risk that the project may not be implementable due to environmental laws. This risk is based in the very high uncertainty whether the high direct impacts of a floodwall would be acceptable to resource agencies. There is also risk due to uncertainty of implementing non-structural measures due to remaining questions about compliance with state and local laws.	Doin parrier islands (Except	\$3,337,000,000	\$378,000,000	3.1	21%	1	2.9	2	237.6	Floodwalls and Levees would reduce innundation in barrier island (except Brigartine Island) communities during higher frequency events.	There is risk that evelaing structures might create a false sense of security during a storm event reducing complisance with evacuation orders in Brigantine, Somers Point, Linwood, Northfield, Pleasantville, and Absecon. People sheltering in place could increase both their personal risk and the risk to emergency responders.	Exposure of critical infrastructure and evacuation routes is lessened on the barner islands, except for Brigantine. Infrastructure and evacuation routes remain vunerable on the mainland and Brigantine.	Potential for reduction in bayside views and access by floodwalls in Ocean City and Absecon Island. Real estate easements required to construct wells could be difficult to obtain. Residual risk to infificatructure and properties that don't qualify for elevation could reduce the robustness of constal communities in Bingantine, Somers Point, Linwood, Northfield, Pleasantville, and Absecon. Additionally, there might be community opposition to selective elevating of structures and the needed real estate easements.
4D2 All Perimeter + Non-Structural	Pass - Elevating structures will reduce damages to buildings, but do not reduce risk to other infrastructure on the mainland. In Ocean City, Absecon Island, and Brigantine, the floodwalls will manage risk for both high and low frequency events.	Pass (BCR>2)	Pass: There is risk that the project may not be implementable due to environmental laws. This risk is based in the very high uncertainty whether the high direct impacts of a floodwall would be acceptabile to resource agencies. There is also risk due to uncertainty of implementing non-structural measures due to remaining questions about compliance with state and local laws.	both barrier islands and mainland communities. Elevating structures does not reduce risk to other critical	\$3,822,000,000	\$368,000,000	2.8	18%	2	2.9	2	287.7	Floodwalls and Levess would reduce innundation in barrier island communities during higher frequency events.	There is risk that evelating structures might create a false sense of security during a storm event reducing compliance with evecusions orders in Somers Point, Lunwood, Northfield, Pleasantville, and Absecon. People sheltering in place could increase both their personal risk and the risk to emergency responders.	Exposure of critical infrastructure and evacuation routes is lessened on the barrier islands. Infrastructure and evacuation routes remain vunerable on the mainland.	Potential for reduction in bayside views and access by floodwalls in Ocean City, Absecton Island, and Brigantine. Real estate easements required to construct walls could be difficult to obtain. Residual risk to infrastructure and properties that don't qualify for elevation could reduce the robustness of coastal communities in Somers Point, Linwood, Northfield, Pleasantville, and Absecton. Additionally, then might be community opposition to selective elevating of structures and the needed real estate easements.

28

4G.8	4G5 + South Ocean City Bay Closur	Pass - Storm surge barriers and bay closures will reduce coastal storm risk during low frequency events, but will not reduce risk from more frequent storm events. Non-structural measures such as building elevation north of the Absecon Bivd Bay closure will manage risk to structures, but not other critical infrastructure.	Pass (BCR>2)	Pass: There is risk that the project may not be implementable due to environmental laws. This risk is based in the very high uncertainty of indirect impacts to water quality and circulation from Storm Surge Barriers and Bay Closures. There is also risk due to uncertainty of implementing non-structural measures due to remaining questions about compliance with state and local laws.	Pass: Provides CSRM benefits to both barrier islands and mainland communities. Elevating structures does not reduce risk to other critical infrastructure. Very low residual risk.	\$5,554,000,000	\$303,000,000	1.9	9%	36	1.8	5	131.9	Storm surge barriers and bay closureswill manage risk from low frequency storms in the area of influence around Great Begg Harbor, but will not address the risk to communities from higher frequency events. Non-structural measures to the control of the Absecon Bay Blyd will reduce risk to structures from musance flooding, but will not impact other critical infrastructure such as roads.	are closed. However, infrastructure is vulnerable whe the storm surge barriers are open. The construction o	As of now, the full extent of the indirect impacts of a storm surge barrier and bay closures are not understood. There is risk that these structures could result in environmental degradation, which can have negative impacts on the recreational and squarollive industries in the study are. However, storm surge barriers will reduce coastal storm risk in mainland communities such as Somers Point, Linuwood, and Northfield during low frequency events when the barrier is closed. Residual risk to infrastructure and properties that don't qualify for devation could reduce the robustness of coastal communities north of the Abscend Blyd bay closure.
4G.7	4G5 + Non-structural and	Pass - Storm surge barriers and bay closures will reduce coastal storm risk during low frequency events, but will not reduce risk from more frequent storm events. Non-structural measures such as building elevation north of the Absecon Blvd Bay flosure will manage risk to structures, but not other critical infrastructure. The loodwall along southern Ocean City will manage risk from both high and low frequency events.	Pass (BCR>1)	Pass: There is risk that the project may not be implementable due to environmental laws. This risk is hased in the very high uncertainty of indirect impacts to water quality and circulation from Storm Surge Barriers and Bay Closures and very high uncertainty whether the high direct impacts of a floodwall would be a ceptabile to resource a generies. There is also risk due to uncertainty of implementing non-structural measure due to remaining questions about compliance with state and local laws.	both barrier islands and mainland communities. Elevating structures does not reduce risk to other critical infrastructure. Very low residual	\$5,574,000,000	\$303,000,000	19	10%	4	1.8	4	157	Storm surge barriers will manage risk from low frequency storms in the area of influence around Great Egg Harbor, but will not address the risk to communities from higher frequency coastal stor to the following the frequency events. Storm surge barriers and bay closures will manage risk from low frequency coastal stor to the will reduce risk to structures from missance flooding but will not impact other entitied infrastructure such as roads. The floodwall in Southern Ocean City will reduce infundation from higher frequency events.	However, Intrastructure is valuerable when the storm surge barries are open. The construction of the bay dosure will elevate Absecon Blyd, which will reduce speciate of the excutation route to coastal storm risk proposed in the executation route to coastal storm risk management for critical infrastructure in this area. More of the bow leaves and source for critical infrastructure in this case. More of the bow leaves and source for critical infrastructure in this case.	begin and by dosures are not understood. There is not, that these strictures could result in environmental degradation, which can have negative impacts on the recreational and aquaculture industries in the study area. However, storm surge barners will reduce coastal storm risk in manifest communities such as Somers Point, Linwood, and
4G.6	4G5 + Non-structural in Southern Ocean City	Pass - Storm surge barriers and bay closures will reduce coastal storm risk during low frequency events, but will not reduce risk from more frequent storm events. Non-structural messures such as building elevation north of the Absecon Bivd Bay dosure will manage risk to structures, but not other critical infrastructure.	Pass (BCR>1)	Pass: There is risk that the project may not be implementable due to environmental laws. This risk is based in the very high uncertainty of indirect impacts to water quality and circulation from Storm Surge Barriers and Bay Closures. There is also risk due to uncertainty of implementing non-structural measures due to remaining questions about compliance with state and local laws.	Pass: Provides CS RM benefits to both barrier islands and mainland communities. Elevating structures does not reduce risk to other critical infrastructure. Very low residual risk.	\$5,521,000,000	\$302,000,000	19	11%	5	1.8	ā	107.1	Storm surge barriers will manage risk from low frequency storms in the area of findluence around Great Egg Harbor, but will not address the risk to communities from higher frequency events. Non-structural measures to the north of the Absecon Bay Blvd and around Coronos fleet will reduce risk to structures from misance flooding, but will not impact other critical infirestructure such as roads.	However, infrastructure is wulnerable when the storm stage barriers are open. The construction of the bay closure will elevate Absecon Blvd, which will reduce exposure of the evacuation route to constal storm rish North of the bay closure and around Corsons Inlet.	As of now, the full extent of the indirect impacts of a storm surge barrier and bay dosures are not understood. There is risk that these structures could result in environmental degradation, which can have negative impacts on the recreasional and aquaciliure indistricts in the study area. However, storm surge barriers will reduce coastal storm risk in mainland communities such as Somers Point, Linwood, and North field drump low frequency events when the barrier is closed. Resi dual risk to infrastructure and properties that don't qualify for devation could reduce the robustness of coastal communities morth of the Absecond Elvd bay closure and around Corsons Inlet.
4G.5	All Closed Less Corson/Little Egg/Absecon + Absecon Blvd + Non-structural in Brigantine and Absecon	Pass - Storm surge barriers and bay closures will reduce coastal storm risk during low frequency events, but will not reduce risk from more frequent storm events. Non-structural measures such as building elevation north of the Absecon Blvd Bay closure will manage risk to structures, but not other critical infrastructure.	Pass (BCR>2)	Pass: There is risk that the project may not be implementable due to environmental laws. This risk is based in the very high uncertainty of indirect impacts to water quality and circulation from Storm Surge Barriers and Bay Closures. There is also risk due to uncertainty of implementing non-structural measures due to remaining questions ab out compliance with state and local laws.	Pass: Provides CSRM benefits to both barrier islands and mainland communities. Elevating structures does not reduce risk to other critical infrastructure. Very low residual risk.	\$5,132,000,000	\$301,000,000	2.0	13%	6	1.8	4	107.1	Storm surge berriers will manage risk from low frequency storms in the area of influence around Great Egg Harbor, but will not address the risk to communities from higher frequency events. Non-structural measures to the routh of the Absecon Bay Blyd will reduce risk to structures from nuisance flooding, but will not impact other critical infrastructure such as roads. No costal storm risk management is provided to communities around Corsons late.	ms the Absection Blvd bay closure during low frequency events when the storm surge barrier is closed. However, infrastructure is uninerable when the storm turners are open. The construction of the bay closure will elevate Absection Blvd, which will reduce speciate of the evanuation route to coastal storm risk North of this bright care and come of Corea Libert.	As of now, the full extent of the indirect impacts of a storm surge barrier and bay closures are not understood. There is risk that fliese structures could result in environmental degradation, which can have negative impacts on the recreational and aquaculture industries in the study area. However, storm surge barriers will reduce coastal storm risk in mainland communities such as Somers Point, Linwood, and Northfield during low frequency events when the barrier is closed. Residual risk to infrastructure and properties that don't qualify for elevation could reduce the robustness of coastal communities north of the Absection Blyd bay closure. No coastal storm risk management on around Corsons hilet can have negative impacts on these communities.
4G.12	4G9 + South Ocean City Bay Closur	Pass - Storm surge barriers and bay closures will reduce coastal storm risk during low frequency events, but will not reduce risk from more frequent storm events. Non-structural measures such as building elevation north of the Absecon Elyd Bay and north of Corsons inlet closure will manage risk to structures, but not other critical infrastructure. The floodwall along Brigantine will manage risk from both high and low frequency events.	Pass (BCR>1)	Pass: There is risk that the project may not be implementable due to environmental laws. This risk is based in the very high uncertainty of indirect impacts to water quality and circulation from Storm Surge Barriers and Bay Closures and very high uncertainty whether the high direct impacts of a floodwall would be a cceptabile to resource agencies. There is also risk due to uncertainty of implementing nom-structural measures due to remaining questions about compliance with state and local laws.	both barrier islands and mainland communities. Elevating structures does not reduce risk to other critical infrastructure. Lowest residual risk	\$6,035,000,000	\$299,000,000	1.8	694	h 7	1.8	5	181.9	Storm surge barriers will manage risk from low frequency storms in the area of influence sound Great Egg Harbor, but will not address the risk to communities from higher frequency events. Non-structural measures to the north of the Absecon Bay Blvd on the mainland will reduce risk to structures from nuisance flooding, but will not impact other critical infrastructure such as roads. The floodwall around Brigantine will reduce insundation from higher frequency events.	events when the storm surge barrier is closed. However, infrastructure is vulnerable when the storm surge barrier are open. The construction of the day closure will elevate Absecon Blvd bay closure will elevate Absecon Blvd which will reduce exposure of the evacuation route to constitution rule. The floorwall service Burgarbies are supported to the story rule. The floorwall service Burgarbies are supported to the story rule. The floorwall service Burgarbies are supported to the story rule. The floorwall service Burgarbies are supported to the story rule. The floorwall service Burgarbies are supported to the story rule.	
4G.11		Pass - Storm surge barriers and hay closures will reduce coastal storm risk during low frequency events, but will not reduce risk from more frequent storm events. Non-structural measures such as building elevation north of the Absecon Bivd Bay and north of Corsons Inlet closure will manage risk to structures, but not other critical infrastructure. The Roodwall along Brigantine and around southern Ocean City will manage risk from both high and low frequency events.	Pass (BCR>1)	Pass: There is risk that the project may not be implementable due to environmental laws. This risk is based in the very high uncertainty of indirect impacts to water quality and circulation from Storm Surge Barriers and Bay. Closures and very high uncertainty whether the high direct impacts of a floodwall would be acceptable to resource a gencies. There is also risk due to uncertainty of implementing non-structural measures due to remaining questions ab out compliance with state and loral laws.	both barrier islands and mainland communities. Elevating structures does not reduce risk to other critical infrastructure, Lowest residual risk	\$6,059,000,000	\$299,000,000	18	6%	8	2.0	4	207.1	Storm surge barriers will manage risk from low frequency storms in the area of influence around Great Egg Harbor, but will not address the risk to communities from higher frequency events. Non-structural measures to the north of the Absecon Bay Blvd on the mainland and around Corsons Inlet to the south will reduce risk to structures from nuseance Booding, but will not addocsor and to the south will reduce risk to structures from nuseance Booding, but will not impact other rintical infrastructure such as roads. The Boodwalls around Brigantine and southern Ocean City will reduce innuh dation from higher frequency events.	routes is lessened around Great Egg linlet and south of the Absecon Blvd bay closure during low frequency events when the storm surge larrier is closed. However, infrastructure is vulnerable when the storm surge barrier is closed. However, infrastructure is vulnerable when the storm surge barrier are open. The construction of the bay document of the seventiers of the seventiers out to to make that storm side the	As of now, the full extent of the indirect impacts of a storm surge barrier and bay closures are not understood. There is risk that these structures could result in environmental degradation, which can have negative impacts on the recreational and aquaculture industries in the study area. However, storm surge barriers will reduce coastal storm risk in mainland communities such as Somers Point, Linwood, and Northfield during low frequency events when the barrier is closed. Resi dust risk to infrastructure and properties that don't quality for elevation could reduce the robustness of coastal communities on the mainland north of the Absecond Blvd bay closure and to the south around Corsons Inlet. There is potential for reduction in beyoide wiews and access by floodwalls in Bing annum and southern Ocean City. Real estate easements required to construct walls could be difficult to obtain.

	All Perimiter Less Seven Miles/Strathmere non-structural	Pass - Elevating structures will reduce damages to buildings, but do not reduce risk to other infrastructure on the mainland. In Cape May City, Wildwood Island and Sea Isle City, the floodwalls will manage risk for both high and low frequency events.	Pass (BCR>1)	Pass: There is risk that the project may not be implementable due to environmental laws. This risk is based in the very high uncertainty whether the high direct impacts of a floodwall would be acceptable to resource a gencies. There is also risk due to uncertainty of implementing non-structural measures due to remaining questions about compliance with state and local laws.	Pass: Provides CSRM benefits to both barrier islands and mainland communities. Elevating structures does not reduce risk to other critical infrastructure.	\$2,287,000,000	\$96,000,000	19	34%	i	3.3	2	182.4	No reduction in innudation during higher frequency events in Strathmers and 7 Mile Island. Floodwalls and Leviess would reduce innundation during higher frequency events in Cap May, the Wildwoods, and Sea Isle City.	There is risk that evel ding structures might create a false sense of security during a storm event reducing compliance with evacuation orders. People sheltering in place could increase both their personal risk and the risk to emergency responders.	Exposure of critical infrastructure and evacuation routes is lessened in the Wildwoods, Cape May, and Sea Isle City. Exposure to critical infrastructure is not lessened in Stathmere and 7 Mile Island. Infrastructure and evacuation routes remain vunerable on the mainland.	Residual risk to infrastructure and properties that don't qualify for elevation in Strathmere and 7 Mile Island could reduce the robustness of those to estal communities. Additionally, there might be community opposition to selective elevating of structures and the needed real estate easements. Along the floodwalls in Sea Isle City, the Wildwoods, and Cape May, there is potential for reduction in bayside views and access by floodwalls. There will also likely be difficulties in obtaining real estate easements required to construct walls.
South	Region (Strathmere to Cape May)														sand Sand Took sandar.		T
4A	All Non-Structural	Pass - elevating structures will reduce damages to buildings, but do not reduce risk to other infrastructure	Pass (BCR>2)	Pass: There is risk due to uncertainty of implementathility of non-structural measures due to remaining questions about compliance with state and local laws.	Pass - High residual risk (79%). Provides CRSM to both mainland and barrier islands	\$1,955,000,000	\$77,000,000	2.1	79%	14	4.2	ij	negligible	No reduction in innudation during higher frequency events	There is risk that evelizing structures might create a false sense of security during a storm event reducing compliance with evacuation orders. People sheltering in place could increase both their personal risk and the risk to emergency responders.		Residual risk to infrastructure and properties that don't qualify for elevation could reduce the robustness of coastal communities. Additionally, there might be community opposition to selective elevating of structures and the needed real estate easements.
4E,3	4E2 + Southern Ocean City Perimeter	Pass - Storm surge barriers will reduce coastal storm risk during low frequency events, but will not reduce risk from more frequent storm events. Elevating structures north of Corsons Inlet and in the vincinity of Absecon, will reduce damages to buildings, but do not reduce risk to other infrastructure. The floodwall in southern Ocean City will manage risk from high and low frequency events.	Pass (BCR>1)	Pass: There is risk that the project may not be implementable due to environmental laws. This risk is based in the very high uncertainty of indirect impacts to water quality and circulation from Storm Surge Barriers and very high uncertainty whether the high direct impacts of a floodwall would be acceptable to resource agencies. There is also risk due to uncertainty of implementing non-structural measures due to remaining questions about compliance with state and local laws.	both barrier islands and mainland communities, but only during low frequency events. The floodwall in	\$7,194,000,000	\$146,000,000	13	16%	13	1.8	3	83	Storm surge barriers will manage risk from low frequency storms in the area of influence around Great Egg Harbor and Absecon Inlets, but will not address the risk to communities from higher frequency events. The floodwal in Southern Ocean City will reduce innundation from higher frequency events.	Storm surge barriers will manage risk from low frequency coastal storms, but will not address the risk to communities from higher frequency events. Additionally, communities on the manifold and around Corsons Inlet and Little Egg Inlet remain wintership as these inlets will not be dosed There is risk that evelating structures might create a false sense of security during a storm event reducing compilatine with evacuation orders in mainland communities adjacent to the Egg Inlet and Corsons Inlet. People sheltering in place could increase both their personal risk and the risk to emergency responders.	Exposure of critical infrastructure and evacuation mutes is lessened around Manasquan and Barnogat Inless during low frequency cents when the storm surge barrier is closed. However, infrastructure is wulnerable when the storm surge barriers are open. The floodwall in Southern Ocean City could improve risk management for critical infrastructure in this area.	As of now, the full extent of the indirect impacts of a storm surge barrier are not understood. There is that these structures could result in environmental degradation, which can have negative impacts on the recreational and aqueucliure industries in the study area. However, storms surge barriers will reduce coastal storm risk in mainland communities during low frequency events when the barrier is closed. Resubul risk to infrastructure and properties that don't qualify for elevation could reduce the robustness of coactal communities on the mainland adjacent to Corsons and Little Egg links. Additionally, there might be community options to selective devants of structures and the needed real reasonance. Potential for reduction in bayside views and access by floodwalls in Southern Coena City. Real estate easements;
4E,4	4E1 + Southern Ocean City Bay Closure + Non-structural	Pass - Storm surge barriers will reduce coastal storm risk during low frequency events, but will not reduce risk from more frequent storm events. Elevating structures north of Corsons Inlet and in the wincinity of Absecon, will reduce damages to buildings, but do not reduce risk to other infrastructure	Pass (BCR>1)	Pass: There is risk that the project may not be implementable due to environmental laws. This risk is based in the very high uncertainty of indirect impacts to water quality and circulation from Storm Surge Barriers. There is also risk due to uncertainty of implementing non-structural measures due to remaining questions about compliance with state and local laws.	Pass: Provides CSRM benefits to both barrier islands and mainland communities, but only during low frequency events.	\$7,174,000,000	\$146,000,000	13	15%	12	1.8	4	57.8	Storm surge barriers will manage risk from low frequency storms in the area of influence around Great Egg Harbor and Absecon Inlets, but will not address the risk to communities from higher frequency events. The floodwal in Southern Ocean City will reduce innundation from higher frequency events.	Storm surge barriers will manage risk from low frequency coastal storms, but will not address the risk to communities from higher frequency events. Additionally, communities on the mainland around Corsons Inlet and Little Egg Inlet remain vulnerable as these inlets will not be closed. There is risk that evelating structures might create a false sense of security during a storm event reducing compliance with evecuation orders in mainland communities adjacent to Little Egg inlet and Corsons Inlet. People sheltering in place could increase both their personal risk and the risk to emergency responders.	Exposure of critical infrastructure and evacuation routes is lessened around Great Egg and Absecon Inlets during low frequency events when the storm surge barrier is closed. However, infrastructure is vulnerable when the storm surge barriers are open. The floodwall in Southern Ocean City could improve risk management for critical infrastructure in this area.	As of now, the full estent of the indirect impacts of a storm surge barrier and bay closures are not understood. Their is risk that these structures could result in environmental degradation, which can have negative impacts on the recreational and aquaculture industries in the study area. However, storm surge barriers will reduce coastal storm risk in mainland communities during low frequency events when the barrier is closed. Residual risk to infrastructure and properties that don't qualify for elevation could reduce the robustness of coastal communities on the mainland adjacent to Little Egg Inlet. Additionally, there might be community opposition to selective elevating of structures and the needed real estate casements.
4E.2	4E1+ Non-Structural	Pass - Storm surge barriers will reduce coastal storm risk during low frequency events, but will not reduce risk from more frequent storm events. Elevating structures in orth of Corsons Inlet and in the vincinity of Absecon, will reduce damages to buildings, but do not reduce risk to other infrastructure	Pass (BCR>1)	Pass: There is risk that the project may not be implementable due to environmental laws. This risk is based in the very high uncertainty of indirect impacts to water quality and circulation from Storm Surge Barriers. There is also risk due to uncertainty of implementing non-structural measures due to remaining questions about compliance with state and local laws.	Pass: Provides CSRM benefits to both barrier islands and mainland communities, but only during low frequency events.	\$7,141,000,000	\$160,000,000	1.4	17%	n	1.8	3	33	Storm surge barriers will manage risk from low frequency storms in the area of influence around Great Egg Harbor and Absecon linets, but will not address the risk to communities from ligher frequency events.	Storm surge barriers will manage risk from low frequency coastal storms, but will not address the risk to communities from higher frequency events. Additionally, communities on the maniland Little Egg Inlet remain willnerable as these inlet swill not be dosed. There is risk that evel sting structures might create a false sense of security during a storm event-reducing compliance with evacuation orders in maniland communities adjacent to Little Egg Inlet.		As of now, the full extent of the indirect impacts of a storm surge barrier are not understood. There is risk that these structures could result in environmental degradation, which can have negative impacts on the recreational and aquaculture industries in the study area. Residual risk to infrastructure and properties that don't qualify for devation could reduce the robustness of coastal communities in Southern Ocean City and Absocon. Additionally, there might be community opposition to selective devating of structures and the needed real estate easements.
4G.9	All Closed Less Corson/Little Egg/Absecon + Absecon Blvd + Brigantine Perimeter+ Non- structural in Absecon	Pass - Storm surge barriers and bay closures will reduce coastal storm risk during low frequency events, but will not reduce risk from more frequent storm events. Non-structural measures such as building elevation north of the Absecon Elvd Bay closure will manage risk to structures, but not other critical infrastructure. The floodwall along Brigantine will manage risk from both high and low frequency events.	Pass (BCR>1)	Pass: There is risk that the project may not be implementable due to environmental laws. This risk is based in the very high uncertainty of indirect impacts to water quality and circulation from Storm Surge Barriers and Bay Closures and very high uncertainty whether the high direct impacts of a floodwall would be acceptabile to resource a gencies. There is also risk due to uncertainty of implementing non-structural measure side to remaining questions about compliance with state and local laws.	both barrier islands and mainland communities. Elevating structures does not reduce risk to other critical infrastructure. Very low residual	\$5,617,000,000	\$296,000,000	19	10%	10	1.8	4	157.1	Storm surge barriers will manage risk from low frequency storms in the area of influence cound Great Egg Harbor, but will not address the risk to communities from higher frequency events. Non-structural measures to the north of the Absecon Bay Blvd on the maniland will reduce risk to structures from nuis airce flooding, but will not impact other critical infrastructure such as roads. The floodwall around Bergantine will reduce innundation from higher frequency events. No coastal storm risk management is provided to communities around Corsons libit.	Storm surge barriers and bay closures will manage risk from low frequency coastal storms, but will not address the risk to communities from higher frequency events. Additionally, communities around Corsons telet remain vulnerable as this inlet will not be closed. There is risk that clevating structures on the mainland north of the Absecon Bay Blvd closure might create a false sense of security during a storm event reducing compliance with evacuation orders. People' sheltering in place could increase both their personal risk and the risk to emergency responders.	the Absecon Blvd bay closure during low frequency events when the storm surge barrier is closed. However, infastructures is unlierable when the storm surge barriers are open. The construction of the bay closure will devate Absecon Blvd, which will reduce exposure of the evacuation route to coastal storm risk. The floodwall around Brigantine could improve risk.	As of now, the full extent of the indirect impacts of a storm surge barrier and bay closures are not understood. There is risk that these structures could result in environmental degradation, which can have negative impacts on the recreational and aquaculture industries in the study area. However, storm surge barriers will reduce coastal storm risk in mainland communities such as Somes Point, Linwood, and Northfield during low frequency events when the barrier is closed. Resi dual risk to infrastructure and properties that don't qualify for devation could reduce the robustness of coastal communities on the mainland north of the Absectional Blod bay closure. There is potential for reduction in bayside views and access by floodwalls in Engantine. Real estate easements required to construct walls could be difficult to obtain No coastal storm risk management on around Corsons Inlet can have negative impacts on these communities.
4G.10	4G9 + Non-structural in Southern Ocean City	Pass - Storm surge barriers and bay closures will reduce coastal storm risk during low frequency events, but will not reduce risk from more frequent storm events. Non-structural measures such as building elevation north of the Absecon Bivd Bay and north of Corsons Inlet closure will manage risk to structure, but not other critical infra structure. The floodwall along Brigantine will manage risk from both high and low frequency events.	Pass (BCR>1)	Pass: There is risk that the project may not be implementable due to environmental laws. This risk is based in the very high uncertainty of indirect impacts to water quality and circulation from Storm Surge Barriers and Bay Closures and very high uncertainty whether the high direct impacts of a floodwall would be a creptable to resource a gencies. There is also risk due to uncertainty of implementing non-structural measures due to renaining questions about compliance with state and local laws.	both barrier island sand mainland communities. Elevating structures does not reduce risk to other critical infrastructure. Very low residual	000,000,300,38	\$297,000,000	18	7%	9	1.8	4	157.1	Storm surge barriers will manage risk from low frequency storms in the area of influence around Great Egg Harbor but will not address the risk to communities from higher frequency events. Non-structural measures to the north of the Abecom Bay Blvd on the mainland and around Corsons Inlet to the south will reduce risk to structures from nus anne flooding, but will not impact other chical infrastructure such as roads. The Boodwall around Brigantine will reduce innundation from higher frequency events.	manage risk from low frequency coastal storms, but will not address the risk to communities from higher frequency events. There is risk that	Exposure of critical infrastructure and evacuation routes is lessened around Great Egg falet and south of the Absecon Blvd bay closure during low frequency events when the shorm surge barrier is closed. However, infrastructure is vulnerable when the storm surge barriers are open. The construction of the bay closure will elevate Absecon Blvd, which will reduce exposure of the evacuation route to coastal storm risk. The floodwall around Brigantine could improve risk management for critical infrastructure in this area. Of the manified north of the Absecon Blvd by closure and around Corsons falet, there is no risk reduction to critical infrastructure or evecuation routes. Modeling would need to be completed to confirm thist the bay closure doesn't induce flooding north of the structure from Little Egg Inlet.	As of now, the full extent of the indirect impacts of a storm surge barrier and bay closures are not understood. There is risk that these structures could result in environmental degradation, which can have negative impacts on the recreational and aquaculture industries in the study area. However, storm surge barriers will reduce coastal storm risk in mainland communities such as Somers Point, Linwood, and Northfield during low frequency events when the barrier is closed. Residual risk to infrastructure and properties that don't qualify for devation could reduce the robustness of coastal communities on the mainland north of the Absecond Blvd bay closure and to the south seround Corsons Inlet. There is potential for reduction in bayside views and access by disodwalls in Bingantine. Real estate easements required to construct walls could be difficult to obtain

A-6) NJBB STUDY AREA MUNICIPALITY INFORMATION

A map with municipalities in the State of New Jersey can be found in Figure 4. Table 8 lists municipalities by study region.

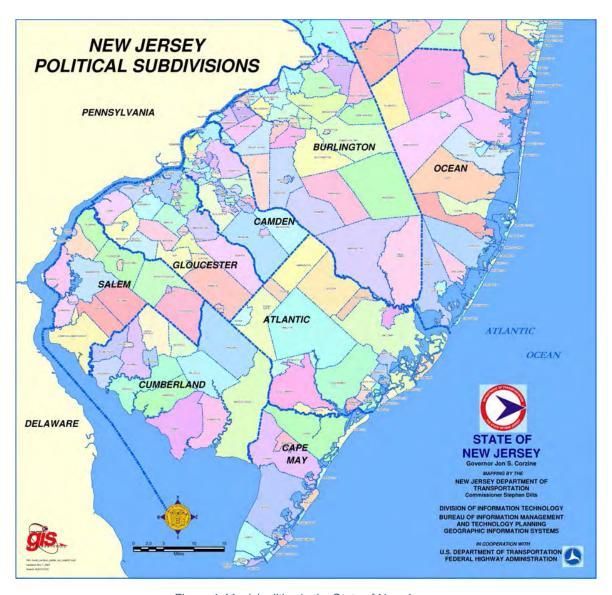


Figure 4: Municipalities in the State of New Jersey

Table 8: NJBB CSRM Feasibility Study Municipalities by Region

Region	NAME	MUN_TYPE	COUNTY
Coastal Lakes	Allenhurst Borough	Borough	MONMOUTH
	Asbury Park	City	MONMOUTH
	Belmar Borough	Borough	MONMOUTH
	Bradley Beach Borough	Borough	MONMOUTH
	Deal Borough	Borough	MONMOUTH
	Interlaken Borough	Borough	MONMOUTH
	Lake Como Borough	Borough	MONMOUTH
	Loch Arbour Village	Village	MONMOUTH
	Long Branch	City	MONMOUTH
	Manasquan Borough	Borough	MONMOUTH
	Neptune City Borough	Borough	MONMOUTH
	Neptune Township	Township	MONMOUTH
	Ocean Township	Township	MONMOUTH
	Sea Girt Borough	Borough	MONMOUTH
	Spring Lake Borough	Borough	MONMOUTH
	Spring Lake Heights Borough	Borough	MONMOUTH
	Wall Township	Township	MONMOUTH
	West Long Branch Borough	Borough	MONMOUTH
Shark River	Avon-by-the-Sea Borough	Borough	MONMOUTH
	Belmar Borough	Borough	MONMOUTH
	Bradley Beach Borough	Borough	MONMOUTH
	Lake Como Borough	Borough	MONMOUTH
	Neptune City Borough	Borough	MONMOUTH
	Neptune Township	Township	MONMOUTH
	Wall Township	Township	MONMOUTH
North	Barnegat Light Borough	Borough	OCEAN
	Barnegat Township	Township	OCEAN
	Bass River Township	Township	BURLINGTON
	Bay Head Borough	Borough	OCEAN
	Beach Haven Borough	Borough	OCEAN
	Beachwood Borough	Borough	OCEAN
	Berkeley Township	Township	OCEAN
	Brick Township	Township	OCEAN
	Brick Township	Township	OCEAN
	Brielle Borough	Borough	MONMOUTH
	Eagleswood Township	Township	OCEAN
	Egg Harbor City	City	ATLANTIC
	Galloway Township	Township	ATLANTIC
	Hammonton	Town	ATLANTIC
	Harvey Cedars Borough	Borough	OCEAN

	Howell Township	Township	MONMOUTH
	Island Heights Borough	Borough	OCEAN
	Lacey Township	Township	OCEAN
	Lakewood Township	Township	OCEAN
	Lavallette Borough	Borough	OCEAN
	Little Egg Harbor Township	Township	OCEAN
	Long Beach Township	Township	OCEAN
	Manasquan Borough	Borough	MONMOUTH
	Manchester Township	Township	OCEAN
	Mantoloking Borough	Borough	OCEAN
	Mullica Township	Township	ATLANTIC
	Ocean Gate Borough	Borough	OCEAN
	Ocean Township	Township	OCEAN
	Pine Beach Borough	Borough	OCEAN
	Point Pleasant Beach Borough	Borough	OCEAN
	Point Pleasant Borough	Borough	OCEAN
	Point Pleasant Borough	Borough	OCEAN
	Port Republic	City	ATLANTIC
	Sea Girt Borough	Borough	MONMOUTH
	Seaside Heights Borough	Borough	OCEAN
	Seaside Park Borough	Borough	OCEAN
	Shamong Township	Township	BURLINGTON
	Ship Bottom Borough	Borough	OCEAN
	South Toms River Borough	Borough	OCEAN
	Stafford Township	Township	OCEAN
	Surf City Borough	Borough	OCEAN
	Toms River Township	Township	OCEAN
	Tuckerton Borough	Borough	OCEAN
	Wall Township	Township	MONMOUTH
	Washington Township	Township	BURLINGTON
Central	Absecon	City	ATLANTIC
	Atlantic City	City	ATLANTIC
	Brigantine	City	ATLANTIC
	Corbin City	City	ATLANTIC
	Dennis Township	Township	CAPE MAY
	Egg Harbor Township	Township	ATLANTIC
	Estell Manor	City	ATLANTIC
	Galloway Township	Township	ATLANTIC
	Hamilton Township	Township	ATLANTIC
	Linwood	City	ATLANTIC
	Longport Borough	Borough	ATLANTIC
	Margate City	City	ATLANTIC
	Maurice River Township	Township	CUMBERLAND

	Northfield	City	ATLANTIC
	Ocean City	City	CAPE MAY
	Pleasantville	City	ATLANTIC
	Somers Point	City	ATLANTIC
	Upper Township	Township	CAPE MAY
	Ventnor City	City	ATLANTIC
	Weymouth Township	Township	ATLANTIC
	Woodbine Borough	Borough	CAPE MAY
South	Avalon Borough	Borough	CAPE MAY
	Cape May	City	CAPE MAY
	Cape May Point Borough	Borough	CAPE MAY
	Dennis Township	Township	CAPE MAY
	Lower Township	Township	CAPE MAY
	Middle Township	Township	CAPE MAY
	North Wildwood	City	CAPE MAY
	Sea Isle City	City	CAPE MAY
	Stone Harbor Borough	Borough	CAPE MAY
	Upper Township	Township	CAPE MAY
	West Cape May Borough	Borough	CAPE MAY
	West Wildwood Borough	Borough	CAPE MAY
	Wildwood	City	CAPE MAY
	Wildwood Crest Borough	Borough	CAPE MAY
	Woodbine Borough	Borough	CAPE MAY

A-7) REFERENCES

National Fish and Wildlife Foundation (NFWF). 2013. www.nfwf.org/HurricaneSandy

New Jersey Department of Community Affairs (2014). New Jersey Department of Community Affairs Action Plan/NJ Community Development Block Grant (CDBG) Disaster Recovery Plan (NJDCA, 2014), 145p.

https://team.usace.army.mil/sites/NAD/PDT/SandyCoastal/Comprehensive%20Study/NACCS%20Research%20List%20and%20Reports/Reports/NewJerseyActionPlanApril-29-FINALdate.pdf.

Partnership for the Delaware Estuary. 2013. Post Sandy Living Shoreline Needs with Funding Request.4p.

Rutgers. 2014a. Strategies for Flood Risk Reduction for Vulnerable Coastal Populations around Barnegat Bay. Draft Report. 106p.

State of New Jersey. 2012. State of New Jersey Hazard Mitigation Plan (2012).

Stockton College of New Jersey. 2014. Beneficial Use of Dredged Material to Restore Wetlands for Coastal Flood Mitigation, Barnegat Bay, New Jersey. Draft Report. 14p.